

Agenda Report for Decision

Meeting Date: 14 October 2021

| Item Name | Development Plan Amendment Advice to the Minister – Local Heritage in Transition Development Plan Amendment by the Mount Barker District Council |
|-------------------|--|
| Presenters | Brett Steiner and Nadia Gencarelli |
| Purpose of Report | Decision |
| Item Number | 3.1 |
| Confidentiality | Not Confidential (Release Delayed). To be released following final decision by the Minister for Planning and Local Government on initiation of the Code Amendment. Anticipated in November 2021 |
| Related Decisions | Mount Barker District Council – Local Heritage in Transition – Statement of Intent Meeting - 21 May 2020 Approval - 26 November 2020 |

Recommendation

It is recommended that the State Planning Commission (the Commission) resolves to:

- 1. Approve the designation of the item as Not Confidential (Release Delayed), with the meeting papers for the item to be released following final decision by the Minister for Planning and Local Government (the Minister) on the approval of the Development Plan Amendment (DPA).
- 2. Advise the Minister that the Commission has considered the advice of its Heritage Panel on the seven properties for which an owner objection was received, and:
 - a. Recommends that the following property is listed as a Local Heritage Place, in accordance with the DPA as lodged for approval:
 - 23 Cameron Road, Mount Barker.
 - b. Recommends that the following three properties are not supported for Local Heritage listing, in accordance with the DPA as lodged for approval:
 - 11 Exhibition Road, Mount Barker.
 - 65-67 Gawler Street, Mount Barker.
 - 15-19 Walker Street, Mount Barker.





- c. Recommends that the following three properties are not supported for Local Heritage listing, and are removed from the DPA:
 - 1/17 Albert Road, Mount Barker.
 - 96 Princes Highway, Littlehampton.
 - 38 Venables Street, Macclesfield.
- 3. Authorise the Chair to approve any minor amendments and sign the advice of the Commission as detailed in the letter to the Minister (**Attachment 1**).

Background

The Mount Barker District Council (the Council) submitted the Local Heritage in Transition DPA to the Minister for approval on 30 June 2021. A copy of the Amendment is provided in **Attachment 2**.

The Commission's Heritage Sub-Committee Panel (the Panel) met on Tuesday 7 September 2021 to hear Council representatives, and to inspect and consider local heritage listing of objector properties. The members of the Panel comprised Allan Holmes (Chair), Bruce Harry and Michael Queale. A copy of the minutes from the Panel meeting is provided in **Attachment 3**.

Council's Development Plan was repealed with the introduction of the Planning and Design Code (the Code) on 19 March 2021. Accordingly, if approved, the proposed Local Heritage Places will be directly translated into the Code as a Code Amendment. Discussion about the legislative context and the Commission's role is provided in **Attachment 4**.

The Panel's advice is provided in relation to the seven properties for which an owner objection was received, and is based upon an assessment against the Local Heritage criteria. The Criteria have transitioned in full from Section 23(4) of the now-repealed *Development Act 1993* (the Development Act) to Section 67(1) of the *Planning, Development and Infrastructure Act 2016* (the PDI Act), and are outlined in **Attachment 5**.

Discussion

The last major review of heritage places was undertaken by Council in 2007, listing 332 Local Heritage Places and 207 contributory items.

In response to development of the Code, Council reviewed all existing contributory items and proceeded with a Local Heritage in Transition DPA. The DPA as released for consultation proposed the elevation of 42 properties to Local Heritage Places. However, in response to public submissions, Council resolved to remove three properties from the DPA. The DPA as lodged for approval proposes the following amendments to the Code:

- The addition of 39 new Local Heritage Places (identified by application of the Local Heritage Place Overlay, and listing in Part 11 of the Code); and
- Associated amendments to the South Australian Property and Planning Atlas (SAPPA), including deletion of Representative Buildings identified as Local Heritage Places, and application of the Heritage Adjacency Overlay to adjoining properties.

There are no changes proposed to Code policy.

The Heritage Panel has recommended that an additional three properties be removed from the DPA as they are not considered to meet the heritage criteria outlined in the PDI Act. If the DPA were amended and approved as recommended by the Panel, it would result in the listing of 36 Local Heritage Places.

Further detail on the rationale for the DPA is contained within the Panel Agenda Report provided in **Attachment 6**. Detail about the transition to the Code is contained in **Attachment 4**.



Panel Hearing

For the purposes of Heritage in Transition DPAs, the Commission provides the owner of the land (if an objection was received) reasonable opportunity to make a submission to the Commission on the proposed designation. This is not a statutory requirement under the PDI Act. However, the Commission previously had a role in fulfilling the functions of the former Local Heritage Advisory Committee under the Development Act, and it is considered appropriate for the Commission to continue to provide such advice for transitional DPAs. To that end, the Attorney-General's Department will continue to seek the Commission's advice on any properties for which an owner objection has been received during consultation, prior to providing the DPA to the Minister for approval. This is to ensure consistency in the local heritage listing process and to manage public expectations about being heard by an independent body (refer to **Attachments 4 and 5**).

In this case, all property owners who objected to the proposed listing of their property were invited to make further written and/or verbal submissions to the Panel. Submissions closed on Wednesday 1 September 2021. No submissions were received. Council's planning staff and heritage advisor attended the hearing to respond to Panel queries.

The key reasons for objection concerned diminished property value, unreasonable costs and requirements associated with heritage listing, loss of heritage significance due to later additions, poor structural integrity, impact on insurance premiums, and incorrect historical survey information.

In response to the objections, Council conducted further investigation of the objector properties and determined to remove three of the seven properties from local heritage listing and retain the remaining four.

The Panel considered that only one of the objector properties satisfied the Local Heritage criteria as set out in Section 67(1) of the PDI Act. The Panel considered that the remaining six properties did not present sufficient evidence to establish the significance of the dwellings to the local area. If the DPA were amended and approved as recommended by the Panel, it would result in the listing of 36 Local Heritage Places.

The Panel's deliberations on the Hearing are recorded in the Panel minutes provided in **Attachment 3**.

Information on each objector property is provided in Attachment 7.

Attachments:

- 1. Letter of advice to the Minister for Planning and Local Government Local Heritage in Transition DPA (#17670231).
- 2. Local Heritage in Transition DPA by the Mount Barker District Council Amendment for Approval (#17583630).
- 3. Heritage Sub-Committee Panel meeting minutes, 7 September 2021 (#17670815).
- 4. Legislative Context and the State Planning Commission's Role (#17669955).
- 5. Section 67(1) Criteria—Planning, Development and Infrastructure Act 2016 (#17578879).
- 6. Heritage Sub-Committee Panel Agenda Report, 7 September 2021 (#17583567).
- 7. Objector Properties—Summary Table (#17581612).

 Prepared by:
 Catherine Hollingsworth

 Endorsed by:
 Brett Steiner

Date: 23 September 2021



17670231

15 October 2021



Level 5, 50 Flinders Street Adelaide SA 5000

GPO Box 1815 Adelaide SA 5001

08 7109 7466 saplanningcommission@sa.gov.au

Hon Vickie Chapman MP Deputy Premier Minister for Planning and Local Government

By email: <u>AttorneyGeneral@sa.gov.au</u>

Dear Minister

Mount Barker District Council—Local Heritage in Transition Development Plan Amendment

Pursuant to section 22(2)(c) of the *Planning, Development and Infrastructure Act 2016* (the PDI Act), the State Planning Commission (the Commission) has met and considered seven properties for which owners have objected to proposed Local Heritage listing as part of the Local Heritage in Transition Development Plan Amendment (DPA) by the Mount Barker District Council (the Council).

The Commission's advice to you is based upon an assessment against the Local Heritage criteria prescribed in Section 67(1) of the PDI Act, and is intended to inform your decision to either adopt, alter and adopt or decline to adopt the DPA.

It should be noted that the DPA released for consultation proposed 42 listings. However, Council resolved to remove three of the seven properties for which an owner objection was received. Accordingly, the DPA lodged for approval only proposes the listing of 39 properties.

The Heritage Sub-Committee Panel (the Panel) of the Commission considered the seven properties for which an owner objection was received. This approach is consistent with the DPA review process that was required under the former *Development Act 1993*.

On 7 September 2021, the Panel undertook inspections and considered submissions provided by the objecting property owners. Having completed its review, the Panel considered that only one of the seven objector properties should be put forward for Local Heritage listing.



The Commission subsequently considered and concurred with the Panel's advice, and recommends:

- a) The following property is listed as a Local Heritage Place, in accordance with the DPA as lodged for approval:
 - 23 Cameron Road, Mount Barker. •
- b) That the following three properties are not supported for Local Heritage listing, in accordance with the DPA as lodged for approval:
 - 11 Exhibition Road, Mount Barker. •
 - 65-67 Gawler Street, Mount Barker,
 - 15-19 Walker Street, Mount Barker.
- c) That the following three properties are not supported for Local Heritage listing, and are removed from the DPA:
 - 1/17 Albert Road, Mount Barker.
 - 96 Princes Highway, Littlehampton.
 - 38 Venables Street, Macclesfield.

In summary, the Commission recommends the amendment of the DPA to list a total of 36 Local Heritage Places.

Copies of the Panel Agenda Reports are provided in Attachments 1 and 2, outlining the process followed.

The Commission would welcome the opportunity to discuss this matter further with you should you require further clarification.

Yours sincerely

Edelen R. Dy

Helen Dyer Chair

Att

- Heritage Sub-Committee Panel—Agenda Report to the Panel, 7 September 2021
 Heritage Sub-Committee Panel—Agenda Report to the State Planning Commission, 14 October 2021

Development Plan Amendment

By the Council

Mount Barker District Council

Local Heritage in Transition Development Plan Amendment

For Authorisation

Declared by the Minister for Planning to be an approved amendment under Regulation 8(1)(d) of the *Planning, Development and infrastructure (Transitional Provisions) Regulations 2017*

.....

Signature

.....

Date of Gazette



Mount Barker District Council

Amendment Instructions Table

| | | Amendment | t Instructions Table | e | |
|------------------------------|---|---|---|---|----------------|
| Nam | e of Local Gov | vernment Area: Mount I | Barker District Council | | |
| Nam | e of Developn | nent Plan Mount Barker | District Council Development Pla | n | |
| Nam | e of DPA: Loca | al Heritage in Transition | Development Plan Amendment | | |
| | | ndment instructions (at nt Plan consolidated on | the time of drafting) relate to the 20 August 2020. | Mount Bar | ker District |
| consc | lidation date, | | Plan have been authorised after th to the following amendment inst t. | | |
| Amendment Instruction Number | Method of Change • Amend • Replace • Delete • Insert | Detail what in the Developm deleted or inserted. If applicable, detail what ma attachments for large bodie | Is Renumbering required (V/N) | Subsequent Policy cross- references requiring update (Y/N) if yes please specify. | |
| COUI text) | NCIL WIDE / G | ENERAL SECTION PROVI | ISIONS (including figures and illus | trations con | itained in the |
| | • | ired (Yes/No): No | | | |
| CALMER STATISTICS. | AND/OR POI ained in the te | | CINCT PROVISIONS (including figu | res and illus | strations |
| TABL | ES | | | N. C. States | |
| Amer | ndments requ | ired (Yes/No): Yes | | | |
| Tabl | e MtB/7 – Co | ontributory Items | | | |
| 1. | REPLACE | Table MtB/7 | With the contents of Attachment A | N | N |
| Tabl | e MtB/8 – Lo | ocal Heritage Places | | | |

Mount Barker District Council

Amendment Instructions Table

| 2. | REPLACE | Table MtB/8 | With the contents of Attachment B | N | N |
|-----|---------------|--------------------------------|--------------------------------------|------------|--------|
| MA | PPING (Struct | ure Plans, Overlays, Enlargeme | nts, Zone Maps, Policy Area & | Precinct N | /laps) |
| Ame | endments req | uired (Yes/No): Yes | | | |
| Мар | o(s) | | | 5 | |
| 3. | REPLACE | Heritage Overlay Map MtB/7 | With the contents of Attachment C | N | N |
| 4. | REPLACE | Heritage Overlay Map MtB/9, | With the contents of Attachment D | N | N |
| 5. | REPLACE | Heritage Overlay Map MtB/10 | With the contents of Attachment E | N | N |
| 6. | REPLACE | Heritage Overlay Map MtB/13 | With the contents of Attachment F | N | N |
| 7. | REPLACE | Heritage Overlay Map MtB/17 | With the contents of Attachment G | N | N |
| 8. | REPLACE | Heritage Overlay Map MtB/18 | With the contents of Attachment H | N | N |
| 9. | REPLACE | Heritage Overlay Map MtB/27 | With the contents of Attachment I | N | N |
| 10. | REPLACE | Heritage Overlay Map MtB/32 | With the contents of Attachment J | N | N |
| 11. | REPLACE | Heritage Overlay Map MtB/34 | With the contents of Attachment K | N | N |
| 12. | REPLACE | Heritage Overlay Map MtB/35 | With the contents of Attachment L | N | N |

Mount Barker District Council

Attachment A

Attachment A

Replacement Table MtB/7 – Contributory Items

Black text – existing Contributory Items already listed in the Development Plan

Red text - deletions from the listing of existing Contributory Items

Table MtB/7 - Contributory Items

| Property Address | Description of Contributory item | Certificate of Title | Heritage NR |
|---|--|-------------------------|---------------------|
| 9-13 Callington Rd CALLINGTON | Memorial Hall | CT 5102/266 | 18706 |
| 26 Murray St CALLINGTON | House (adj. post office) | CT 5306/247 | 18708 |
| 41 Murray St CALLINGTON | Barn | CT 5280/195 | 18709 |
| 13-21 North Tce CALLINGTON | School | CT 5403/295 | 18707 |
| 11 Donald St DAWESLEY | Cottage | CT 5531/748 | 18710 |
| 26-32 Donald St DAWESLEY | Cottage (rendered, c1850's) | CT 5554/477 | 18711 |
| 31 Donald St DAWESLEY | House | CT 5734/371 | 18712 |
| Lot 21 Princes Hwy DAWESLEY | Shed | CT 5817/657 | 18713 |
| 2-4 Adelaide Rd ECHUNGA | Post office | CT 5167/481 | 18714 |
| 12 Adelaide Rd ECHUNGA | General store | CT 5309/313 | 18715 |
| 18 Adelaide Rd ECHUNGA | House | CT 5401/569 | 18716 |
| 22 Adelaide Rd ECHUNGA | Cottage | CT 5144/71 | 18717 |
| 26 Adelaide Rd ECHUNGA | Settlers cottage | CT 5171/924 | <mark>1871</mark> 9 |
| 27 Adelaide Rd (cnr Battunga Rd) ECHUNGA | House (federation) | CT 5085/136 | 18721 |
| 34-36 Adelaide Rd ECHUNGA | House & barn | CT 5595/756 | 18720 |
| Echunga Rd (cnr Adelaide Rd) ECHUNGA | War Memorial Garden inc. memorials & pioneer memorial tree | CT 5755/748 | 18722 |
| 3 High St ECHUNGA | House (c1920s) | CT 5896/17 | 18723 |
| Princes Hwy KANMANTOO | Bluestone guttering & kerb | RR | 18724 |
| Princes Hwy / Mine Rd KANMANTOO | The Triangle, site of Miners' Arm Hotel | RR | 18725 |
| Lot 10 Princes Hwy KANMANTOO | Cottage | CT 5712/134 | 18726 |
| Lot 12 Princes Hwy KANMANTOO | Cottage | CT 5800/371 | 18727 |
| Lot 14 Princes Hwy KANMANTOO | Cottage | CT 5665/892 | 18728 |
| 7 Baker St LITTLEHAMPTON | House (c1910) | CT 5482/470 | 18729 |
| 9 Baker St LITTLEHAMPTON | House (c1910) | CT 5523/141 | 18730 |
| 4 Coppins Rd LITTLEHAMPTON | Oak Tree | CT 5399/989 | 18731 |
| 1 Darnley St LITTLEHAMPTON | House | CT 5894/794 | 18732 |
| 8 Princes Hwy LITTLEHAMPTON | Cottage (double gable) | CT 5777/386 | 18733 |
| 10 Princes Hwy LITTLEHAMPTON | House (brick, 1920's) | CT 5110/255 | 18734 |

| Property Address | Description of Contributory item | Certificate of Title | Heritage NR |
|------------------------------------|--|-------------------------|----------------|
| 12 Princes Hwy LITTLEHAMPTON | Cottage (stone with brick quoins) | CT 5688/5 | 18735 |
| 18 Princes Hwy LITTLEHAMPTON | Cottage (stone - brick quoins) | CT 5571/13 | 18736 |
| 20 Princes Hwy LITTLEHAMPTON | Cottage (stone, brick quoins) | CT 5276/175 | 18737 |
| 21 Princes Hwy LITTLEHAMPTON | Cottage (brick) | CT 5071/265 | 18738 |
| 24 Princes Hwy LITTLEHAMPTON | Cottage (weatherboard) | CT 5796/975 | 18739 |
| 26 Princes Hwy LITTLEHAMPTON | Cottage (brick) | CT 1829/107 | 18740 |
| 28 Princes Hwy LITTLEHAMPTON | Cottage (brick) | CT 5439/356 | 18741 |
| 42 Princes Hwy LITTLEHAMPTON | Cottage | CT 5286/874 | 18742 |
| 44 Princes Hwy LITTLEHAMPTON | Cottage (brick) | CT 5286/908 | 18743 |
| 46 Princes Hwy LITTLEHAMPTON | Cottage Rendered | CT 5431/459 | 18744 |
| 52 Princes Hwy LITTLEHAMPTON | Cottage (stone with brick quoins) | CT 5709/117 | 18745 |
| 67-69 Princes Hwy LITTLEHAMPTON | Nursery outbuilding | CT 5494/484 | 18746 |
| 78 Princes Hwy LITTLEHAMPTON | House & outbuildings | CT 5307/61 | 18747 |
| 82 Princes Hwy LITTLEHAMPTON | Pair of shops (1930s) | CT 5747/325 | 18749 |
| 85 Princes Hwy LITTLEHAMPTON | House | CT 5862/45 | 18750 |
| 87 Princes Hwy LITTLEHAMPTON | House | CT 5809/653 | 18751 |
| 96 Princes Hwy LITTLEHAMPTON | House (1920s) | CT 5099/695 | 18752 |
| 98 Princes Hwy LITTLEHAMPTON | House | CT 5099/696 | 18753 |
| 102 Princes Hwy LITTLEHAMPTON | House | CT 5530/511 | 187 54 |
| 106 Princes Hwy LITTLEHAMPTON | House | CT 5273/107 | 18755 |
| 108 Princes Hwy LITTLEHAMPTON | House (Tudor) | CT 5509/629 | 18756 |
| 5 West Tce LITTLEHAMPTON | House | CT 5536/250 | 18757 |
| 7 West Tce LITTLEHAMPTON | | CT 5742/212 | 18758 |
| 15 Cunliffe St MACCLESFIELD | House | CT 5301/962 | 18759 |
| 2 Kingrose St MACCLESFIELD | Parklands former night paddock | CT 5385/678 | 18760 |
| Todd St MACCLESFIELD | Row of 8 Robinia Pseudacacia trees opp. Davenport's house | RR | 18761 |
| 1 Todd St MACCLESFIELD | House | CT 5473/167 | 18762 |
| 3 Todd St MACCLESFIELD | House | CT 5405/386 | 18763 |
| 4 Todd St MACCLESFIELD | Todd Street Road Reserve - adjacent no's 6,8 & 10 Todd St - Council Reserve - Row of 6 early Robinia trees opposite Davenport's House site reputedly planted by Davenport. | CT 5434/740 | 18764 |

| Property Address | Description of Contributory item | Certificate of Title | Heritage NR |
|---------------------------------------|--|----------------------|---------------------|
| 5 Todd St MACCLESFIELD | Site of Samuel Davenport's House | CT 5486/228 | 18765 |
| 12-14 Todd St MACCLESFIELD | Cottage & Barn | CT 5773/258 | 18766 |
| 2 Venables St MACCLESFIELD | Soldiers' Memorial Oval, entrance | CT 5755/758 | 18767 |
| 7 Venables St MACCLESFIELD | House | CT 5159/292 | 18768 |
| 14 Venables St MACCLESFIELD | House | CT 5332/881 | 18769 |
| 38 Venables St MACCLESFIELD | House & outbuildings | CT 5301/964 | 18770 |
| 43 Venables St MACCLESFIELD | Hawthorn House, Robinson House (replaced orig Marker House in c 1880's) | CT 5772/347 | 18771 |
| 47-49 Venables St MACCLESFIELD | Footbridge (Catholic Church) | CT 5162/760 | 18772 |
| 3 Battunga Rd MEADOWS | House (boot maker) | CT 5059/343 | 1877 <mark>3</mark> |
| 5 Battunga Rd MEADOWS | cottage to rear house | CT 5067/654 | 18774 |
| 7 Battunga Rd MEADOWS | House | CT 5612/545 | 18775 |
| 6 Kondoparinga Rd MEADOWS | House | CT 5224/767 | 18776 |
| Mawson Rd /Battunga Rd MEADOWS | Battunga Gardens 1938 | RR | 18777 |
| Lot 832 Mawson Rd MEADOWS | House | CT 5405/835 | 18780 |
| Lot 840 Mawson Rd MEADOWS | Oval, including site of fr show pavilion | CT 5849/44 | 18778 |
| Lot 861 Mawson Rd /Mill St MEADOWS | War Memorial & Garden | CT 5787/342 | 18779 |
| 27 Mawson Rd MEADOWS | House | CT 5130/512 | 18781 |
| 29 Mawson Rd MEADOWS | House & slab shed | CT 5106/171 | 18782 |
| 64 Mawson Rd MEADOWS | House, fr general store | CT 5471/421 | 18784 |
| 80 Mawson Rd MEADOWS | Shed | CT 5073/615 | 18787 |
| 81 Mawson Rd MEADOWS | Uniting Church, inc remains of original Methodist chapel & stained glass windows | CT 5399/892 | 18788 |
| 53 Michelmore Lane MEADOWS | Cottage with bake-oven | CT 5945/770 | 18789 |
| 2 Adelaide Rd MOUNT BARKER | House | CT 5560/799 | 18790 |
| 8 Adelaide Rd MOUNT BARKER | House | CT 5581/910 | 18792 |
| 46 Adelaide Rd MOUNT BARKER | Brick house | CT 5662/913 | 18794 |
| 1 Albert Rd MOUNT BARKER | House | CT 5540/551 | 18796 |
| 3 Albert Rd MOUNT BARKER | House | CT 5818/300 | 18797 |
| 5 Albert Rd MOUNT BARKER | House | CT 5091/129 | 18798 |
| 11 Albert Rd MOUNT BARKER | House | CT 5255/614 | 18799 |
| 12 Albert Rd MOUNT BARKER | House | CT 5494/773 | 18800 |

| Property Address | Description of Contributory item | Certificate of Title | Heritage NR |
|--|----------------------------------|--|---------------------|
| 13 Albert Rd MOUNT BARKER | House | CT 5656/211 | 18801 |
| 17 Albert Rd MOUNT BARKER | House | CT 5849/604 | 18803 |
| 18 Albert Rd MOUNT BARKER | House | CT 5110/202 | 18804 |
| 19 Albert Rd MOUNT BARKER | House | CT 5769/314 | 18805 |
| 20 Albert Rd MOUNT BARKER | House | CT 5625/581 | 18806 |
| 21 Albert Rd MOUNT BARKER | House | CT 5479/784 | 18807 |
| 22 Albert Rd MOUNT BARKER | House | CT 5933/514 | 18808 |
| 23 Albert Rd MOUNT BARKER | House | CT 5129/438 | 18809 |
| 2 Alexandrina Rd MOUNT BARKER | Memorial Engine | CT 5827/279 | 18810 |
| 2 Alexandrina Rd MOUNT BARKER | Clover Memorial Gates | CT 5827/279 | 18811 |
| 3 Alexandrina Rd MOUNT BARKER | House | CT 5888/690 | 18812 |
| 9 Alexandrina Rd MOUNT BARKER | House | CT 5333/708 | 18813 |
| 28 Alexandrina Rd MOUNT BARKER | House | CT 5245/919 | 18814 |
| 7 Cameron Rd MOUNT BARKER | Edwardian House | CT 5119/866 | 18815 |
| 11 Cameron Rd MOUNT BARKER | Cottage | CT 5784/768 CT 5784/769 | 18816 |
| 13 Cameron Rd MOUNT BARKER | Edwardian house | CT 5785/444 | <mark>1881</mark> 7 |
| 15 Cameron Rd MOUNT BARKER | Elm cottage | CT 5292/720 | 18818 |
| 19 Cameron Rd MOUNT BARKER | Edwardian house | CT 5898/403 | 18819 |
| 23 Cameron Rd MOUNT BARKER | Edwardian house | CT 5252/25 | 18820 |
| 27 Cameron Rd MOUNT BARKER | House, Applewood | CT 5099/753 | 18821 |
| Daddow Rd MOUNT BARKER | Barn (stone ruin) | CT 5108/665 | 18822 |
| Daddow Rd MOUNT BARKER | Fr Stable | CT 5108/665 | 18626 |
| 1 Druids Ave MOUNT BARKER | House | CT 5497/167 | 18627 |
| 3 Druids Ave MOUNT BARKER | House | CT 5242/317 | 18628 |
| 3 Dutton Rd MOUNT BARKER | House | CT 5158/125 | 18630 |
| Exhibition Rd MOUNT BARKER | Avenue of street trees | CT 5827/279 CT 5756/80 CT 5756/790 | 18642 |
| 4 Exhibition Rd MOUNT BARKER | House | CT 5090/998 | 18631 |
| 3 Exhibition Rd MOUNT BARKER | House | CT 5468/136 | 18632 |
| 11 Exhibition Rd MOUNT BARKER11 Exhibition Rd MOUNT BARKER | <u>Cottage</u> Cottage | <u>CT</u> <u>5357/420</u> CT 5357/420 | <u>18634</u> 18634 |

| Property Address | Description of Contributory item | Certificate of Title | Heritage NR |
|---|--|---|--------------------|
| 13 Exhibition Rd MOUNT BARKER | Cottage | CT 5649/727 | 18636 |
| 17 Exhibition Rd MOUNT BARKER | House | CT 5512/35 | 18638 |
| 20 Exhibition Rd MOUNT BARKER | House | CT 5376/557 | 18639 |
| 22 Exhibition Rd MOUNT BARKER | House | CT 5540/893 | 18640 |
| 24 Exhibition Rd MOUNT BARKER | House | CT 5690/185 | 18641 |
| 2 Fletcher Rd MOUNT BARKER | House | CT 5250/256 | 18643 |
| 2 Gawler St MOUNT BARKER | House | CT 5662/794 | 18646 |
| 5 Gawler St MOUNT BARKER | Shop | CT 5485/201 | 18647 |
| 7-7a Gawler St MOUNT BARKER | Retail shops, new image & Hillbillies | CT 5852/252 | 18648 |
| 17 Gawler St MOUNT BARKER | Retail newsagents | CT 5802/493 | 18649 |
| 19 Gawler St MOUNT BARKER | Thrifty hardware | CT 5802/494 | 18650 |
| 24 Gawler St MOUNT BARKER | Grace Cottage, shop & café | CT 5128/322 | 18651 |
| 35a Gawler St MOUNT BARKER | Retail, Christian Care & Share op shop | CT 5839/247 | 18652 |
| 54-58 Gawler St MOUNT BARKER | Offices, former 1914 post office | CT 5440/532 | 18653 |
| <u>65-67 Gawler St MOUNT</u> <u>BARKER65-67 Gawler St MOUNT</u> BARKER | Retail shops, fr stockyard buildingRetail shops, fr stockyard building | <u>CT</u> 5128/774 CT 5128/774 | <u>186541865</u> 4 |
| 17 Hampden Rd MOUNT BARKER | House | CT 5327/93 | 18657 |
| 19 Hampden Rd MOUNT BARKER | House | CT 5463/869 | 18658 |
| Howard Lane MOUNT BARKER | Von Doussa Memorial | | 18659 |
| 5 Hutchinson St MOUNT BARKER | House | CT 5131/770 | 18660 |
| 7 Hutchinson St MOUNT BARKER | House | CT 5302/87 | 18661 |
| 38 Hutchinson St MOUNT BARKER | Presbyterian Manse | CT 5483/225 | 18663 |
| 2 Kia Ora St MOUNT BARKER | House | CT 5269/713 | 18666 |
| 2a Kia Ora St MOUNT BARKER | House | CT 5503/893 | 18667 |
| 3 Kia Ora St MOUNT BARKER | House | CT 5230/469 | 18668 |
| 4 Kia Ora St MOUNT BARKER | House | CT 5707/660 | 18669 |
| 5 Kia Ora St MOUNT BARKER | House | CT 5593/760 | 18670 |
| 6 Kia Ora St MOUNT BARKER | House | CT 5258/119 | 18671 |
| 7 Kia Ora St MOUNT BARKER | House | CT 5292/47 | 18838 |
| 8 Kia Ora St MOUNT BARKER | House | CT 5112/992 | 18839 |
| 9 Kia Ora St MOUNT BARKER | House | CT 5513/324 | 18840 |
| 11 Kia Ora St MOUNT BARKER | House | CT 5437/63 | 18841 |

| Property Address | Description of Contributory item | Certificate of Title | Heritage NR |
|---|--|--|--------------------|
| 13 Kia Ora St MOUNT BARKER | House | CT 5112/237 | 18842 |
| 3 Mann St MOUNT BARKER | House | CT 5513/5 | 18847 |
| 31 Mann St MOUNT BARKER | House | CT 5866/962 | 1 88 48 |
| 1 McLaren St MOUNT BARKER | Cottage | CT 5327/711 | 18843 |
| 3 McLaren St MOUNT BARKER | Cottage | CT 5211/821 | 18844 |
| 5 McLaren St MOUNT BARKER | Mill Cottage | CT 5133/702 | 18845 |
| 9 McLaren St MOUNT BARKER | Mill Cottage to rear (Dunn) | CT 5460/713 | 18846 |
| 1 Mill St MOUNT BARKER | House | CT 5245/197 | 18849 |
| 3 Mill St MOUNT BARKER | House | CT 5496/820 | 18850 |
| 4 Mill St MOUNT BARKER | House | CT 5263/141 | 18851 |
| 5 Mill St MOUNT BARKER | House | CT 5390/960 | 18852 |
| 6 Mill St MOUNT BARKER | House | CT 5083/216 | 18853 |
| 7 Mill St MOUNT BARKER | House | CT 5513/289 | 18854 |
| 8 Mill St MOUNT BARKER | House | CT 5056/405 | 18855 |
| 9 Mill St MOUNT BARKER | House | CT 5258/139 | 18856 |
| 2 Pridmore Tce MOUNT BARKER | House | CT 5708/409 | 18857 |
| 3 Pridmore Tce MOUNT BARKER | House | CT 5472/999 | 18858 |
| 4 Pridmore Tce MOUNT BARKER | House | CT 5255/414 | 18859 |
| 8 Pridmore Tce MOUNT BARKER | House | CT 5257/596 | 18860 |
| 1 Railway PI MOUNT BARKER | Fr Railway Cottage | CT 5094/65 | 18861 |
| Springs Rd MOUNT BARKER | Trees | CT 5755/761 | 18863 |
| 1a Stephen St MOUNT BARKER | House, fr stables of St Leonards | CT 5774/185 | 18864 |
| 2 Stephen St MOUNT BARKER | House | CT 5933/477 | 18865 |
| 4 Stephen St MOUNT BARKER | House | CT 5189/882 | 18866 |
| <u>15-19 Walker St MOUNT</u> BARKER15-19 Walker St MOUNT BARKER | Retail shop, deli & cafeRetail shop, deli & cafe | <u>CT</u> <u>5802/492</u> CT 5802/492 | <u>18867</u> 18867 |
| 8 Wellington Rd MOUNT BARKER | House | CT 5422/845 | 18869 |
| 10 Wellington Rd MOUNT BARKER | House | CT 5165/209 | 18870 |
| 12 Wellington Rd MOUNT BARKER | House | CT 5738/301 | 18871 |
| 14 Wellington Rd MOUNT BARKER | House | CT 5451/460 | 18872 |
| 16 Wellington Rd MOUNT BARKER | House | CT 5485/634 | 18873 |
| 18 Wellington Rd MOUNT BARKER | House | CT 5060/562 | 18874 |

| Property Address | Description of Contributory item | Certificate of Title | Heritage NR |
|-------------------------------|----------------------------------|-------------------------|----------------|
| 20 Wellington Rd MOUNT BARKER | House | CT 5859/509 | 18875 |
| 22 Wellington Rd MOUNT BARKER | House | CT 5398/928 | 18876 |
| 24 Wellington Rd MOUNT BARKER | House | CT 5312/455 | 18877 |
| 28 Wellington Rd MOUNT BARKER | House | CT 5845/46 | 18878 |
| 30 Wellington Rd MOUNT BARKER | House | CT 5898/595 | 18879 |
| 32 Wellington Rd MOUNT BARKER | House | CT 5377/995 | 18880 |
| 34 Wellington Rd MOUNT BARKER | House | CT 5223/897 | 18881 |
| 36 Wellington Rd MOUNT BARKER | House | CT 5795/373 | 18882 |
| 37 Wellington Rd MOUNT BARKER | House | CT 5712/647 | 18883 |
| 19 De Gacher St NAIRNE | Tree | CT 5752/927 | 18885 |
| 5 Edinborough St NAIRNE | Cottage | CT 5813/79 | 18886 |
| 11 Edinborough St NAIRNE | Cottage (stone, C19) | CT 5779/71 | 18887 |
| 13 Edinborough St NAIRNE | House | CT 5805/778 | 18888 |
| 19 Edinborough St NAIRNE | Cottage (stone) | CT 5380/608 | 18889 |
| Junction St NAIRNE | Old Gum Tree, stump & plaque | RR | 18891 |
| 14 North Rd NAIRNE | Cottage | CT 5100/817 | 18902 |
| 22 North Rd NAIRNE | Stone cottage | CT 5106/304 | 18903 |
| 37 Princes Hwy NAIRNE | House | CT 5903/296 | 18892 |
| 40 Princes Hwy NAIRNE | Railway cottage | CT 5776/236 | 18893 |
| 41 Princes Hwy NAIRNE | House | CT 5298/229 | 18894 |
| 42 Princes Hwy NAIRNE | Cottage | CT 5376/445 | 18895 |
| 44 Princes Hwy NAIRNE | Cottage | CT 5280/737 | 18896 |
| 46 Princes Hwy NAIRNE | House (stone) | CT 5501/540 | 18897 |
| 84 Princes Highway NAIRNE | Market Square | CT 5861/638 | 21949 |
| 114-116 Princes Hwy NAIRNE | Pair of shops | CT 5532/869 | 18900 |
| 115 Princes Hwy NAIRNE | Shop & residence | CT 5541/534 | 18899 |
| 120 Princes Hwy NAIRNE | House (Haine) | CT 5445/170 | 18901 |
| 33 South Tce NAIRNE | House | CT 5152/987 | 18905 |
| Noodside Rd NAIRNE | Dam | CT 5951/13 | 18906 |
| | | | |

Mount Barker District Council

Attachment B

Attachment B

Replacement Table MtB/8 – Local Heritage Places

Black text – existing Contributory Items already listed in the Development Plan

Red text – new or amended Local Heritage Places proposed by the Development Plan Amendment

Table MtB/8 - Local Heritage Places

| Property Address | Description and/or Extent of Listed Place | Lot No. or Part Sec | Plan No. | Certificate of Title | Section 23(4) Criteria | Heritage NR |
|---|---|---------------------------|----------|-------------------------|------------------------------|----------------|
| Alston Rd BLAKISTON | The Oaks - house & fencing; House constructed of coursed local stone with painted dressings, a hipped cgi roof, return veranda, painted red- brick chimneys with moulded coursing, timber-framed openings with timber doors and timber-framed double- hung sash windows. Fencing includes timber post-and-rails fencing, stone and cast-iron fencing and hedging. | Lot 50 | D15523 | CT 5687/914 | a d | 18301 |
| Blakiston Rd BLAKISTON | Blakiston Dairy Factory; Walls constructed of random sandstone with red-brick dressings, a cgi gable roof, timber-framed openings with timber doors and windows, and a large cellar & raised loading bay | Lot 1 | D23122 | CT 5183/65 | a b c d | 18303 |
| Dalebank Ct BLAKISTON | Dalebank - house & outbuilding; Stone walls with brick dressings, cgi roofs, timber-framed openings with timber doors and timber- framed double-hung sash windows, red-brick chimneys, & cgi veranda with timber posts. | Lot 53 | D55251 | CT 5822/758 | a d | 18304 |
| 7 How <mark>a</mark> rd Ct BLAKISTON | Barn,Fireworks Nursery; Substantial barn constructed of local stone with cgi gable roof and timber-framed openings | Lot 7 | D11122 | CT 5643/577 | a d | 18306 |
| Joseph Rd BLAKISTON | Cottage; Cottage Stone walls with red-brick dressings, cgi gable roof, timber-framed openings with timber doors & timber-framed multi-paned casement windows, and red- brick chimneys | Lot 54 | D55251 | CT 5822/759 | a d | 18307 |
| Harrogate Rd BRUKUNGA | fr Watts Brickworks (chimney) & tunnel; Rectangular brick chimney with metal banding and bracing at regular intervals. Also any surviving remnants of associated tunnel under road | Pce 91 | F208242 | CT 5477/341 | acdef | 18837 |

| lable | WITB/8- | Local | Heritage | Places | |
|-------|---------|-------|----------|--------|--|
| | | | | | |

| Property Address | Description and/or Extent of Listed Place | Lot No. or Part Sec | Plan No. | Certificate of Title | Section 23(4) Criteria | Heritage NR |
|--------------------------------|---|--|--|---|------------------------------|----------------|
| Harrogate Rd BRUKUNGA | Cottage; Walls constructed of local Watts bricks, Watts' brick chimneys and coursing, cgi gable roof with skillion section to rear, timber-framed openings with timber doors & timber-framed windows, and raked cgi veranda with timber posts [excluding later infill]. | Lot 91 | F160630 | CT 5524/761 | a d | 18836 |
| Pyrites Rd BRUKUNGA | Byrth Homestead, wall & chimney; Substantial house with walls constructed of local stone with hipped cgi gable roofs [excluding later tiles on one section], timber-framed openings with timber doors & timber-framed windows, chimneys with coursing to top, and cgi veranda with timber posts. Also stone garden wall including stone chimney with moulding and coursing. | Lot 30 | F160569 | CT 5651/407 | acef | 18674 |
| Archer Hill Rd BUGLE RANGES | Bugle Ranges Cemetery; Late 19th-century and early 20th- century gravestones including marble stones, cast-iron railings and stone fencing and bases. | | H150900 | CT 5755/680 | ac | 18309 |
| Blakiston Rd BUGLE RANGES | Blakiston Hall & outbuildings; Stone walls, hipped cgi roofs, concave cgi veranda, original chimneys, timber-framed- openings with timber doors and timber-framed windows | Lot 100 | DP5608 | CT 5852/549 | adef | 18308 |
| Bonython Rd BUGLE RANGES | House, Trenance (former gallery); Stone walls with red- brick dressing constructed in late 19th and early 20th century stages with central arched entrance, red-brick coursing, hipped cgi roof, timber-framed openings and bay windows with timber doors & timber-framed double- hung sash windowns & red- brick chimneys, excluding c. 1990's internal alterations and c. 1970's former gallery addition. | Lot 11 | D42017 | CT 5866/988 | a d | 18312 |
| Bonython Rd BUGLE RANGES | Trenance - Barn; Stone walls with red-brick dressings and timber lintels, cgi gable roof, red-brick chimney, and timber- framed openings with timber door and timber-framed casement window. | Lot 53 Lot 20 Lot 11 Lot 12 Lot 13 | D47060 D47060 D47060 D47060 D47060 | CT 5866/989 CT 5866/989 CT 5866/989 CT 5866/989 CT 5866/989 | a b d | 18313 |

| Tubic Milbio | Loodiffentage fildeed |
|--------------|-----------------------|
| | |

| Property Address | Description and/or Extent of Listed Place | Lot No. or Part Sec | Plan No. | Certificate of Title | Section 23(4) Criteria | Heritage NR |
|--------------------------------|---|-------------------------------|----------|---|------------------------------|----------------|
| Bugle Range Rd BUGLE RANGES | Stone Bridge; Bridge with 3 metre span comprising a pair of abutments constructed of cut stone with picked-stone quoins, between which runs timber stringers now covered by bitumen road. | | | RR | a c d | 18310 |
| Bugle Range Rd BUGLE RANGES | Well; Stone-lined well (19th- century) | Lot 10 | D19205 | CT 5396/945 | a d | 18311 |
| Bunnett Rd BUGLE RANGES | Unalla; Stone walls [partly painted], hipped cgi roofs, raked veranda on timber posts, timber-framed openings with timber doors & timber- framed double-hung sash windows, & [painted] red-brick chimneys | Lot 3 Lot 4 Sec 2874 | | CT 5530/733 CT 5530/733 CT 5530/733 | a d | 18315 |
| Bunnett Rd BUGLE RANGES | Stone & timber bridge; Stone rubble abutments (some cut) with span comprising timber trunk beams (bearers) and timber-plank stringers above | | | RR | acd | 18314 |
| Pursell Rd BUGLE RANGES | Pursell farm - house, slab barn & stone shed; Slab barn with timber frame, timber-slab cladding, cgi gable roof and timber-framed openings and slab door. Stone shed or dairy-cellar comprising large cut stone walls (local pink stone), a cgi gable roof and timber-framed openings. House with stone walls, red- brick dressings, timber detailing, hipped and gable cgi roofs, red-brick chimneys and timber-framed openings with timber doors and windows | Lot 86 | F159763 | CT 5405/408 | a b d | 18316 |
| Stamps Rd BUGLE RANGES | Glenella, house, barn & garden; House: [rendered] stone walls, hipped roof [excluding later tiles], timber- framed openings with timber doors and windows, [painted] red-brick chimneys. Barn: stone walls with red-brick dressings, timber lintels, cgi gable roof and timber-framed openings. | Lot 5 | D14064 | CT 5710/878 | a d | 18317 |

| Property Address | Description and/or Extent of Listed Place | Lot No. or Part Sec | Plan No. | Certificate of Title | Section 23(4) Criteria | Heritage NR |
|---|---|---------------------------|----------|-------------------------|------------------------------|----------------|
| Wistow- Strathalbyn Rd BUGLE RANGES | Fr Bugle Ranges School; School building constructed of freestone rubble with good quality stone detailing including flat arches over openings, parapet gables with coping, projecting sills, cgi gable roof, red-brick chimney, timber-framed openings, timber doors and timber- framed, multi-paned, double- hung sash windows | Lot 52 | F10913 | CT 5474/875 | acd | 18318 |
| Goolwa Rd BULL CREEK | Culvert-Cattle Arch; Stone- walled and -lined culvert including stone arch [excluding later concrete walling | | | RR | abcd | 18319 |
| Goolwa Rd BULL CREEK | Farm - house,cottage & stone barn; This farm complex includes the original c1850s cottage, the later larger farmhouse, and a stone barn. Significant fabric of house and cottage includes stone walls with red-brick dressings and timber detailing, hipped cgi roofs, timber-framed openings with timber doors & timber- framed windows, red-brick chimneys, and concave cgi return veranda with timber posts. Barn is a stone building with red-brick dressings, cgi gable roofs, timber-framed openings with timber door & timber-framed windows. | Lot 52 | D42461 | CT 5283/671 | a b d | 18320 |
| Nicol Rd BULL CREEK | House & Farm Complex; Extended house constructed of local stone with finely- detailed brickwork to openings (including voussoirs of bricks on edge over cambered arches), cgi gable roof with parallel gable roof to rear and skillion-roofed stone section to LHS, red-brick chimneys, and timber-framed openings with timber doors & timber-framed double-hung sash windows. There are two doors with fanlights to the front of the house, and a board door with timber lintel to the skillion addition, which also has cut- stone dressings. This may have been an early smithy | Pce 3 | F40225 | CT 5752/54 | a b d | 18363 |

| Property Address | Description and/or Extent of Listed Place | Lot No. or Part Sec | Plan No. | Certificate of Title | Section 23(4) Criteria | Heritage NR |
|----------------------------------|---|---------------------------|--------------------|----------------------------|------------------------------|----------------|
| Back Callington Rd CALLINGTON | House & outbuildings, fr row of railway cottages; Walls of local stone with red-brick dressings including cambered arches over openings, hipped cgi roofs, timber-framed openings with timber doors & timber-framed double-hung sash windows, & red-brick chimneys. Outbuildings are stone with red-brick dressings, raked cgi roofs and timber- framed opening | Lot 1 | F12101 | CT 5240/662 | abde | 18364 |
| Back Callington Rd CALLINGTON | Springbank homestead; Early cottage, barn, stables, rainwater tank and outbuildings: all walls constructed of local stone with brick quoins, gable and lean- to cgi roof forms, timber- framed openings with timber doors, excluding 1940's dwelling | Lot 25 | D60948 | CT 5892/420 | a b d | 18333 |
| 11 Callington Rd CALLINGTON | Bremer Mine - chimney, engine house & ruins; Stone ruins including all surviving stonework, and some timber frames to openings, timber lintels and timber detailing | Lot 11 | F17046 | CT 5352/569 | abcdef | 18365 |
| Hannam St CALLINGTON | Miners Row Cottages & ruined outbuilding: [Rendered] stone walls with parapet gables and bricks-on-end flat arches over some openings, cgi gable and skillion roofs, substantial stone and red-brick chimneys & timber-framed openings with timber doors and windows. The outbuilding - neighbouring ruin is constructed of local stone with stone and some brick dressings | Lot 28 | F160767 F160767 | CT 5846/312 CT 5846/312 | a b d f | 18366 |

| Property Address | Description and/or Extent of Listed Place | Lot No. or Part Sec | Plan No. | Certificate of Title | Section 23(4) Criteria | Heritage NR |
|---------------------------------|--|---------------------------|----------|-------------------------|------------------------------|----------------|
| 39 Hannam St CALLINGTON | Rivers Cottage, stone walls, cellar & bakers oven; Walls constructed of local stone with red-brick dressings, cgi gable roofs with skillion section to rear of house, timber-framed openings with timber doors & timber-framed casement and double-hung sash windows, red-brick chimneys, and cgi veranda with timber posts. House has attached bake- house. Other significant structures include stone cellar with cgi gable roof and timber- framed openings, stone barn and stone walls | Lot 36 | F160775 | CT 5498/510 | a b d | 18367 |
| 2-4 Montefiore St CALLINGTON | Callington Hotel, former stable, outbuilding, outbuildings & walls; [Rendered and painted] stone walls with rendered dressings and parapets, hipped cgi roofs, timber-framed openings with timber doors & timber- framed windows & red-brick chimneys (excluding corner section of hotel). Stone boundary walls including curved wall. | Lot 19 | F160758 | CT 5392/303 | acdf | 18368 |
| 5 Montefiore St CALLINGTON | Cottage, fr miners cottage; Walls constructed of local stone with stone dressings, cgi-clad timber-shingle gable roof with skillion section to rear, timber-framed openings with timber doors & timber- framed windows [front windows replaced], red-brick chimney, and raked cgi veranda with timber posts | Lot 92 | F163794 | CT 5306/523 | a b d | 18369 |
| 6 Montefiore St CALLINGTON | Shop, fr Gehrikes Butcher; Walls constructed of local stone with rendered dressings, parallel hipped cgi roofs, timber-framed openings with timber doors & timber- framed windows, red-brick chimneys, and concave cgi veranda with timber posts | Lot 20 | F160759 | CT 5811/126 | a c d | 18370 |

| rubio milbro | Loodinontagoniaooo |
|--------------|--------------------|
| | |

| Property Address | Description and/or Extent of Listed Place | Lot No. or Part Sec | Plan No. | Certificate of Title | Section 23(4) Criteria | Heritage NR |
|-----------------------------------|--|----------------------------|-------------------------------|---|------------------------------|----------------|
| 9 Montefiore St CALLINGTON | Shop, residence & stables (MacKay); Walls constructed of local stone with red-brick dressings, hipped cgi roof, timber-framed openings with timber doors & timber-framed double-hung sash windows, red-brick chimneys, and cgi veranda with timber posts. Stable has stone walls, cgi roof and timber-framed openings. | Lot 2 | F137616 | CT 5248/56 | acd | 18371 |
| 10-12 Montefiore St CALLINGTON | House(Rainsford), fr shop & residence, fr bank; Walls constructed of [painted] local stone with red-brick dressings including coursing to ornamental parapet gable with flanking pillars, hipped cgi roof, timber-framed openings with timber dors, and timber- framed windows including shop windows, red-brick chimneys, and cgi concave veranda with timber posts and timber detailing | Lot 91 Lot 46 Lot 91 | F200478 F160785 F160785 | CT 5363/939 CT 5413/776 CT 5413/776 | acd | 18372 |
| 11 Montefiore St CALLINGTON | fr Miners cottage & fr bank; Walls constructed of [rendered] local stone, cgi gable roof with skillion section to rear, timber-framed openings with timber doors & timber-framed windows (some modernised), [rendered] red- brick chimneys, and later cgi concave veranda with timber posts | Lot 34 | F160773 | CT 5547/968 | acd | 18373 |

| Property Address | Description and/or Extent of Listed Place | Lot No. or Part Sec | Plan No. | Certificate of Title | Section 23(4) Criteria | Heritage NR |
|--------------------------------|---|---------------------------|---------------------|----------------------------|------------------------------|----------------|
| 14 Montefiore St CALLINGTON | fr Phillips store & residence, cellar, barn & walls; Store Walls constructed of stone, red brick dressing and hipped cgi roof, timber lintels and hipped cgi roof. Features include timber-framed openings and a stone chimney. Limestone boundary wall connecting to the mid- 19th-century section at the rear of the 1898 shop; an early section to rear with timber lintels and timber- framed openings, shop windows to front, timber- framed openings to front, and a concave cgi veranda with timber posts. Rear store room stone building with cgi gable roof and timber-framed openings. Stone with a cgi gable roof and timber-framed openings. | Lot 29 Lot 91 | F1680768 F205421 | CT 5402/154 CT 5402/156 | a d e | 18374 |
| 19 Montefiore St CALLINGTON | House, former bakery & residence (Marshman); Walls constructed of [painted] local stone with red-brick dressings including coursing and parapet gable, hipped (shop) and gable (residence) cgi roofs, timber-framed openings with timber doors & timber- framed windows, red-brick chimneys, and later cgi verandas with timber posts | Lot358 Lot 40 | F210334 F160779 | CT 5780/609 CT 5817/433 | acd | 18375 |
| 21 Montefiore St CALLINGTON | House; Walls constructed of [painted] local stone with red- brick dressings, cgi gable and skillion roof, timber-framed openings with timber doors & timber-framed windows, redbrick chimneys, and cgi veranda with timber posts. | Lot 39 | F160778 | CT 5417/761 | a b d | 18376 |
| 22 Murray St CALLINGTON | St Peter's Lutheran Church; Rendered] stone church building with parapet, some coursing and projecting dressings, cruciform plan, cgi gable roofs with central spired cupola, stone coped parapet to entrance end with similar porch, lancet windows including blind lancet around name stone, timber-framed openings including timber doors and windows, and 'S'- braces | Lot 665 | F210641 | CT 5780/508 | abcdf | 18322 |

| Property Address | Description and/or Extent of Listed Place | Lot No. or Part Sec | Plan No. | Certificate of Title | Section 23(4) Criteria | Heritage NR |
|-------------------------------|--|---|--|--|------------------------------|---------------------------|
| 24-26 Murray St CALLINGTON | House; Whole of external form and materials of the dwelling including original double- fronted timber cottage and early brick addition of projecting gable form. The bricked-up doorway to the western side is an important feature of the structure | Lot 91 Lot 92 | F163784 F163785 | CT 5306/109 CT 5306/247 | a c | 18323 18708 |
| 27 Murray St CALLINGTON | Cottage & bake-oven; Walls constructed of [rendered] local stone with red-brick dressings, hipped cgi roof with skillion section to rear, timber-framed openings with timber doors & timber-framed double-hung sash windows, red-brick chimneys including bake-oven and chimney to rear, and cgi o-gee veranda with timber posts and cast-iron brackets [excluding infill and side additions] | Lot 227 Lot 21 Lot 22 Lot 23 Lot 91 | F210203 F210203 F210203 F210203 | CT 5832/84 CT 5832/84 CT 5832/84 CT 5832/84 | a b d | 18324 |
| 29 Murray St CALLINGTON | Cottage & bake-oven; Walls constructed of [rendered] local stone with red-brick dressings, hipped [tile-profile zincalume] roof with skillion section to rear, timber-framed openings with timber doors & timber- framed windows, red-brick chimneys including bake-oven and chimney to rear, and cgi veranda with timber posts | Lot 2 | F125101 | CT 5219/124 | a b d | 18325 |

I

| Property Address | Description and/or Extent of Listed Place | Lot No. or Part Sec | Plan No. | Certificate of Title | Section 23(4) Criteria | Heritage NR |
|--------------------------------|---|---------------------------|------------------|----------------------------|------------------------------|---------------------------|
| 34-36 Murray St CALLINGTON | Garage, fr Tavistock Hotel (1859-8); [Rendered] building with some surviving original stonework, original timber lintels, some timber detailing including to openings and cgi gable roof. [20th-century parapeted façade is not included in the significant fabric]. House, fr Primitive Methodist Chapel & remnant to rear; Walls constructed of [painted] local sandstone rubble with rendered dressings with parapet gables and belfry to front, cgi gable, roof to church and porch, large skillion- roofed stone vestry to rear, timber-framed-opening with timber doors & timber framed multi-paned lancets [some windows have been replaced], and stone porch to front. Also detached remains of stone walls of rear. | Lot 101 | D53789 | CT 5754/865 | ac | 18326 |
| 41 Murray Street CALLINGTON | House, fr Primitive Methodist Chapel & remnant to rear; Walls constructed of [painted] local sandstone rubble with rendered dressings with parapet gables and belfry to front, cgi gable, roof to church and porch, large skillion- roofed stone vestry to rear, timber-framed opening with timber doors & timber-framed multi-paned lancets [some windows have been replaced], and stone porch to front. Also detached remains of stone walls of rear. Incl. walls constructed of local limestonesandstone with red brick quoins, hipped corrugated steel sheet roof, timber framed openings | Lot 2 Lot 50 | D19740 F35626 | CT 5274/183 CT 5280/195 | a b c d f | 18327 18709 |
| North Tce CALLINGTON | Barn, Neptune Depot, fr Jaensch garage; Stone walls with stone dressings, hipped cgi roof and timber-framed openings | Lot 386 | F211172 | CT 5803/693 | acd | 18329 |

1

1

| Property Address | Description and/or Extent of Listed Place | Lot No. or Part Sec | Plan No. | Certificate of Title | Section 23(4) Criteria | Heritage NR |
|-------------------------------|---|---------------------------|----------------|----------------------------|------------------------------|----------------|
| 23-29 North Tce CALLINGTON | Primary School; Walls constructed of local stone with red-brick dressings; cgi gable roof with timber detailing to gable including decorative bracing, spandrels and finial (school); hipped cgi roof (fr residence) with skillion section to rear; timber-framed openings with timber doors & timber-framed windows; red- brick chimneys; and cgi verandas with timber posts | Lot 3 Lot 4 | F4078 F4078 | CT 5505/683 CT 5505/683 | acd | 18328 |
| 32-36 North Tce CALLINGTON | Cottage, fr Spinks cottage & tank; Walls constructed of local stone with stone dressings, hipped cgi roof, timber-framed openings with timber doors & timber-framed windows, stone and red-brick chimney, and later cgi veranda with timber posts. Also large stone-walled water- tank to rear | Lot 248 | F210224 | CT 5803/690 | a b d | 18330 |
| Princes Hwy CALLINGTON | Station master's cottage & water tower; Rendered] stone and brick walls, cgi gable and skillion roof, timber-framed openings with timber doors & timber-framed double-hung sash windows, [painted] red- brick chimneys, and cgi veranda with timber posts. Water tower is an early-20th- century concrete structure | Lot 5 | F30515 | CT 5407/488 | a d e | 18331 |
| Éclair Mine Rd CALLINGTON | Staughton Village; Two cottages and shearing shed constructed of local stone rubble with stone dressings, hipped cgi roof, timber-framed openings with timber doors, and substantial stone chimneys. The fomers village layout and setting include dry stone walling, stone ruins and a nearby cemetery. | Lot 8 | F160747 | CT 5389/349 | a b d | 24138 |

| Property Address | Description and/or Extent of Listed Place | Lot No. or Part Sec | Plan No. | Certificate of Title | Section 23(4) Criteria | Heritage NR |
|---------------------------|---|---------------------------|--------------------|----------------------------|------------------------------|----------------|
| 3-9 Bower St DAWESLEY | House, fr Creamery; Walls constructed of local stone with some local 'slag-brick' dressings (generated by copper smelters) with upper- window cambered-arch dressings of Watts' bricks, a pyramidal roof [excluding later zincalume tile-profile cladding], timber-framed openings with timber doors & timber-framed windows, and projecting stone and slag-brick chimney with Watt's-brick stack | | F210991 F210991 | CT 5755/241 CT 5755/241 | abcd | 18334 |
| 4-6 Bower St DAWESLEY | House, fr Bacon Factory; Walls constructed of local stone with local 'Watts'-brick dressings, cgi gable roof with skillion section to side, timber- framed openings including rounded arch over loft window, multi-paned dormer windows, timber doors & timber-framed windows | Lot 92 | F208282 | CT 5890/776 | abcd | 18335 |
| 2-4 Donald St DAWESLEY | House, fr Dawesley School; Walls constructed of [rendered] local stone with brick dressings, hipped cgi roof with skillion section to rear, timber-framed openings with timber doors & timber- framed double-hung sash windows, and [rendered] red- brick chimneys | Lot 19 Lot 20 | F161055 F161055 | CT 5305/371 CT 5305/371 | ac | 18336 |
| 12 Donald St DAWESLEY | House, fr cheese factory office; Walls constructed of [painted] local stone with cgi gable roof with skillion section and hipped-roofed building to rear, timber-framed openings with timber doors & timber- framed windows, red-brick chimneys, and later cgi bull- nose veranda with timber posts | 15 | F107774 | CT 5187/40 | a b d | 18337 |
| 4 Hawthorn St DAWESLEY | Cottage; Walls constructed of [rendered] local stone, hipped cgi roof with skillion section to rear, timber-framed openings with timber doors & timber- framed multi-paned double- hung sash windows, brick chimneys, and continuous cgi veranda with timber posts | Lot 662 | F211448 | CT 5786/241 | a b d | 18340 |

| Property Address | Description and/or Extent of Listed Place | Lot No. or Part Sec | Plan No. | Certificate of Title | Section 23(4) Criteria | Heritage NR |
|-----------------------------|--|---------------------------|----------|-------------------------|------------------------------|----------------|
| Jury Rd DAWESLEY | Doiran Park - house; House has walls constructed of local stone with [rendered] dressings, cgi gable roofs with skillion sections to rear, timber-framed openings with timber doors & timber-framed double-hung sash windows, red-brick chimneys [some painted]. | Lot 3 | F54885 | CT 5802/118 | a b d | 18341 |
| Princes Hwy DAWESLEY | House, fr Native Valley Wesleyan Chapel; Walls constructed of local stone with substantial pink-stone blocks used for dressings and a later red-brick-brick 'chancel', cgi gable roof with hip to 'chancel', timber-framed openings with timber doors & timber-framed lancet windows | Lot 1 | F7546 | CT 5313/513 | abcd | 18342 |
| Princes Hwy DAWESLEY | The Brae, fr copper smelters - house, barns & stone tank; House & attached outbuilding, large barn (barn1), long barn (barn2) and separate outbuilding, and stone tank. Walls constructed of blocks of local stone including some use of 'cinder-blocks' and Watt's bricks, cgi gable roof, barn1 with skillion section to side, timber-framed openings with timber doors & timber- framed windows, and brick chimney to office. Stone tank is circular and constructed of local stone | Lot 21 | D55267 | CT 5817/657 | abcdef | 18344 |
| 2 Princes Hwy DAWESLEY | Post office & residence, cnr Smyth Rd; Walls constructed of local stone with red-brick dressings, cgi gable roof with skillion section to side and parapet front-facing gable with Watts'-brick coping, timber- framed openings with timber doors & timber-framed double- hung sash windows, [painted] red-brick chimneys, and cgi bull-nose verandas with timber posts | | F160575 | CT 5802/956 | acdf | 18343 |
| Sawpit Gully Rd DAWESLEY | Barn, SE of Harrogate Rd; Large barn constructed of local stone with cgi gable roof with skillion section to side, timber-framed openings with timber doors & timber-framed windows | Lot 1 | D36403 | CT 5118/208 | a b d f | 18345 |

| Property Address | Description and/or Extent of Listed Place | Lot No. or Part Sec | Plan No. | Certificate of Title | Section 23(4) Criteria | Heritage NR | |
|---|--|---------------------------|----------|----------------------------|------------------------------|----------------|---------------------------|
| 1-3 Adelaide Rd (cr High) ECHUNGA | fr Institute; Walls constructed of [painted] local stone with rendered dressings including half-round arches over front- facing openings and parapet with moulded coursing, cgi gable roof with hip section to rear, timber-framed openings with timber doors & timber- framed double-hung sash windows. [Significant fabric does not include inappropriate 20th-century façade, modern parapet, veranda and coverings to front and sides] | Lot 100 | D59384 | CT 5894/249 | acf | 18346 | |
| 2-4 Adelaide Road ECHUNGA | Post Office; Whole form and fabric of the original four- roomed residence and office, including small enclosed entry porch to western end and remnant letter slots with self- closing flaps | Lot 707 | F5803 | CT 5167/481 | ac | 18714 | |
| 7 Adelaide Rd ECHUNGA | fr Coaching Station; Buildings constructed of coursed local stone with stone and red-brick dressings, parapet walls to stable and coach station, with the latter having a rare curved roofline and projecting coping. Hipped and skillion cgi roofs, timber-framed openings with timber doors & timber-framed double-hung sash windows, rendered red-brick chimneys, and cgi verandas with timber posts | Lot 456 | F5682 | CT 5107/285 | a b c d e f | 18347 | |
| 8-10 Adelaide Rd ECHUNGA | Shop & residence; Timber- framed building with pressed- metal cladding, hipped cgi roof with gablets, timber-framed openings with timber doors & timber-framed windows, and cgi veranda with timber posts | Lot 442 Lot 441 | | CT 5206/104 CT 5498/402 | ac | 18348 | |
| 12 Adelaide Rd ECHUNGA | General Store; External walls supporting the main roof, stepped parapet frontage and shopfront, excluding visible side additions | Lot 440 | F5760 | CT 5309/313 | <u>ња</u> с | 18715 | Formatted: Font: Arial, 9 |

| 1 | able | WILD/0- | LUCal | nentaye | FIACES | |
|---|------|---------|-------|---------|--------|--|
| | | | | | | |

| Property Address | Description and/or Extent of Listed Place | Lot No. or Part Sec | Plan No. | Certificate of Title | Section 23(4) Criteria | Heritage NR |
|--|--|---------------------------|--------------------|----------------------------|------------------------------|----------------|
| 13 Adelaide Rd ECHUNGA | Shop, Echunga Deli; Walls constructed of local stone with hipped cgi roof with skillion section to rear, timber-framed openings with timber doors & timber-framed windows, and later cgi veranda with timber posts [excluding 20th-century additions] | Lot 453 | F5682 | CT 5231/502 | ac | 18349 |
| 14 Adelaide Rd ECHUNGA | House; Walls constructed of coursed blocks of local stone with continued stonework to corners and red-brick dressings around windows. Also a [Colorbond] gable roof with skillion section to rear redesigned and rebuilt incorporating the original chimney, timber-framed openings with timber doors & timber-framed double-hung sash windows, stone chimney, and iron ties, curved metal sun-hoods with braces over windows. Excludes porch and fence. | Lot 439 | F5760 | CT 5503/88 | abcd | 18350 |
| 32 Adelaide Rd ECHUNGA | Echunga Uniting Church fr new Church; Walls constructed of local stone with red-brick dressings, cgi gable roof, timber-framed openings with timber doors & timber- framed lancet windows, red- brick buttresses with capping, and timber detailing to gable ends. | Lot 10 | F218956 | CT 5937/496 | acdf | 18351 |
| Aldgate- Strathalbyn Rd ECHUNGA | Echunga Cemetery & surrounds; Cemetery: late- 19th and early-20th-century gravestones including grave surrounds. Cemetery 'surrounds' consisting of significant woodland including indigenous trees and understoreys | | H105300 H105300 | CT 5755/755 CT 5856/216 | acdeg | 18353 |
| 1 Angus Rd (cr Church Hill Rd) ECHUNGA | Hagen Arms Hotel; Walls constructed of local stone with [rendered] red-brick dressings, surviving brick parapets, cgi roof, timber-framed openings with timber doors & timber- framed windows, & red-brick chimneys. [The 1928 roof structure with its gable and continuous veranda-line detracts from the 1857 character of the building] | | F5771 | CT 5295/705 | acdf | 18354 |

| Property Address | Description and/or Extent of Listed Place | Lot No. or Part Sec | Plan No. | Certificate of Title | Section 23(4) Criteria | Heritage NR |
|------------------------------|--|---------------------------|----------|-------------------------|------------------------------|----------------|
| 6 Church Hill Rd ECHUNGA | House & Outbuildings, fr Police Station, cells & stables; Walls constructed of local stone with stone and red-brick dressings (including some particularly-fine brickwork over cambered arches) and some parapets with coping atop upper skillion walls, hipped cgi roof with skillion section to rear (police station) and cgi skillion roofs to cells and stables, timber-framed openings with timber doors & timber-framed double-hung sash windows with some reinforced fanlights, red-brick chimneys, and cgi veranda with timber posts | Lot 489 | 5771 | CT 5085/752 | acdef | 18357 |
| 19 Church Hill Rd ECHUNGA | House & Outbuildings, fr School & house; School: walls constructed of local stone with stone plinth, red-brick dressings [rendered to sides], cgi gable roof, timber-framed openings with timber doors & timber-framed double-hung sash windows. House: walls constructed of local stone with [rendered] red-brick dressings and projecting coursing, hipped cgi roof with skillion section to rear, timber-framed openings with timber doors & timber-framed double-hung sash windows, and hipped concave cgi veranda with timber posts | Lot 752 | 7757 | CT 5348/527 | a c d f | 18358 |
| 21 Church Hill Rd ECHUNGA | St Mary's Anglican Church & cemetery; Church has walls constructed of [rendered] local stone with cgi gable roof with gabled porch to front, timber- framed openings with pointed arches above with timber doors (double doors to front) & timber-framed lancet windows with coloured mullion glass, rendered buttresses and cross and belfry at top of porch gable. Cemetry includes various stone headstones (including marble) and stone and concrete grave surrounds | Lot 2 | 963 | CT 5695/318 | acdef | 18359 |

| Property Address | Description and/or Extent of Listed Place | Lot No. or Part Sec | Plan No. | Certificate of Title | Section 23(4) Criteria | Heritage NR |
|--------------------------|---|---------------------------|----------|-------------------------|------------------------------|----------------|
| Echunga Rd ECHUNGA | War memorial garden incl. memorials, pioneer memorial tree and public park containing mature deciduous trees and conifers, lawns and hedges, and featuring a monument comprising an obelisk constructed of Macclesfield marble | Section 155 | 105300 | <u>CR</u> 5755/748 | a | 18722 |
| Echunga Rd ECHUNGA | Cottage; Walls constructed of local stone with red-brick dressings, hipped cgi roof with skillion section to rear, timber- framed openings with timber doors & timber-framed double- hung sash windows, red-brick chimneys with molded coursing to top, and later cgi veranda with timber posts | Lot 33 | F159910 | CT 5871/60 | a d | 18486 |
| Echunga Rd ECHUNGA | Echunga Primary School; Walls constructed of red bricks with half-hipped cgi roof, timber-framed openings with timber doors & timber- framed windows, and projecting red-brick chimneys | | H105300 | CT 5758/34 | ac | 18360 |
| Echunga Rd ECHUNGA | Cottage & fr miner's hut (989154; Miner's cottage: timber-framed with wattle-and- daub infill panels and some later cgi cladding, deteriorating hipped cgi roof, timber-framed openings with timber doors & timber-framed windows, and substantial stone chimney with red-brick stack. House is timber-framed with cgi cladding, cgi gable roof with skillion section to rear, timber-framed openings with timber doors & timber- framed double-hung sash windows, and later cgi veranda with timber posts | | H105300 | CT 5506/928 | a b d | 18361 |
| 1 Marianna St ECHUNGA | House; [Rendered walls constructed of local stone with red-brick dressings, hipped cgi roof, timber-framed openings with timber doors & timber- framed double-hung sash windows, [painted] red-brick chimneys, and a concave cgi return veranda with timber posts | Lot 728 | F5898 | CT 5406/489 | a d | 18487 |

I

| Property Address | Description and/or Extent of Listed Place | Lot No. or Part Sec | Plan No. | Certificate of Title | Section 23(4) Criteria | Heritage NR |
|--|---|---------------------------|----------|-------------------------|------------------------------|----------------|
| Aldgate- Strathalbyn Rd FLAXLEY | Carfax - house & well; Original 1840s building consists of three-roomed building to front with [rendered] freestone walls and timber-framed openings. 1926 fabric includes later [rendered] walls with timber- framed openings with timber doors & timber-framed double- hung sash windows, cgi roof and unusual circular chimneys built of 'hollow stone drums' [Stark]. Also stone-lined well | | D20427 | CT 5447/121 | abe | 18490 |
| Aldgate- Strathalbyn Rd FLAXLEY | Davenport Cemetery; Cemetery clearing amongst stand of substantial eucalypts, including some remaining headstones and grave surrounds. | Lot 756 | F5984 | CT 5847/681 | abce | 18494 |
| Aldgate- Strathalbyn Rd FLAXLEY | Flaxley Uniting Church, fr Methodist; Walls constructed of local stone with cgi gable roof, timber-framed openings with timber doors & timber- framed windows with half- round arches above, and a gable-roofed porch with date- stone above | Lot 836 | F6199 | CT 5796/202 | acd | 18496 |
| Aldgate- Strathalbyn Rd FLAXLEY | House, fr Flaxley PO; [Rendered] stone and brick walls, cgi gable roof with skillion section to rear, timber- framed openings with timber doors & timber-framed windows, red-brick chimney [excluding later veranda]. | Lot 833 | F6199 | CT 5755/474 | a d e | 18495 |
| Monmouth Farm Rd FLAXLEY | Monmouth Farm; Walls constructed of [rendered] local stone with red-brick dressings, hipped cgi roof, timber-framed openings with timber doors & timber-framed windows, and red-brick chimneys | Lot 2 | D35474 | CT 5350/228 | a d e | 18491 |
| Aldgate- Strathalbyn Rd HAHNDORF | House, fr Biggs Flat-Echunga Goldfields School; Walls of roughly squared, random- coursed, dressed sandstone with red-brick dressings & chimneys, stone parapet, hipped cgi roof, and timber- framed openings with timber doors and windows. | Lot 46 | F159923 | CT 5462/898 | ac | 16250 |

| Property Address | Description and/or Extent of Listed Place | Lot No. or Part Sec | Plan No. | Certificate of Title | Section 23(4) Criteria | Heritage NR |
|---------------------------|--|---|---------------------------------|--|------------------------------|----------------|
| 59 Auricht Rd HAHNDORF | Fr Lubasch House, kitchen, bake-oven & wisteria; Three associated separate buildings constructed of local rubble stone [part rendered] with cgi gable roofs [front building hipped at one end], timber- framed openings with timber doors & timber-framed casement windows, corbelled bake-oven with smokehouse, and red-brick chimneys. Also, early wisteria plant. | Lot 11 | F10866 | CT 5139/921 | a b d e g | 18497 |
| 21 Church St HAHNDORF | fr Strempel House; Walls constructed of local stone with red-brick dressings including coursing, hipped roof [excluding tile-profile zincalume cladding] with skillion section to rear, timber- framed openings with timber doors & timber-framed casement (side) and double- hung sash (front) windows, red-brick chimneys, and hipped veranda with timber posts [excluding cladding and infill]. | Lot 86 | F157121 | CT 5796/264 | a e | 18500 |
| 24 Church St HAHNDORF | St Michael's Lutheran School; Walls constructed of local stone with projecting rendered red-brick dressings, cgi hipped-gable roof with hipped addition, and timber-framed openings with timber doors & timber-framed windows | Lot 100 Lot 101 Lot 102 Lot 14 | D82 D82 D82 D82 D82 | CT 5507/490 CT 5507/490 CT 5507/490 CT 5507/490 | ac | 18498 |
| 35 Church St HAHNDORF | House; Walls constructed of local stone with red-brick dressings, hipped cgi roof with timber-framed openings with timber doors & timber-framed windows, red-brick chimneys, and cgi veranda with timber posts | Lot 3 | F157138 | CT 5535/898 | a d | 18377 |
| 37 Church St HAHNDORF | House; [Rendered] walls with cgi gable roof with hipped roof to first stage and gable roof to later stage with skillion section to rear, timber-framed openings with two sets of timber doors facing street and timber-framed windows, [rendered] red-brick chimneys, and cgi veranda with substantial timber posts | Lot 20 | D22748 | CT 5399/847 | abcd | 18378 |

| rable | WILD/0- | Local | Heritage Places |
|-------|---------|-------|-----------------|
| | | | |

| Property Address | Description and/or Extent of Listed Place | Lot No. or Part Sec | Plan No. | Certificate of Title | Section 23(4) Criteria | Heritage NR |
|------------------------------|--|---------------------------|----------|-------------------------|------------------------------|----------------|
| 39 Church St HAHNDORF | House; [Rendered] walls with cgi gable roof with hipped section to LHS end and skillion section to rear, timber- framed openings with timber doors & timber-framed windows, [rendered] red-brick chimneys, and cgi veranda with timber posts | Lot 200 | D48591 | CT 5503/72 | a d | 18379 |
| Echunga Rd HAHNDORF | Hahndorf Cemetery; Large public cemetery including marble and stone monuments, headstones, brick and concrete grave surrounds and some metal railing | | H105300 | CT 5865/304 | ce | 18380 |
| 16 English St HAHNDORF | St Paul's Anglican Church; Walls constructed of local stone with red-brick dressings, cgi gable roof with skillion section to rear and gable- roofed porch to front, timber- framed openings with timber doors & timber-framed lancet windows, and iron cross atop front gable | Lot 9 | F157044 | CT 5811/621 | abcdf | 18381 |
| Mt Barker Rd HAHNDORF | Sacred oak, Hahndorf Nursing Home; Located alongside the creek and near the Hahndorf Nursing Home drive, the 'sacred oak' is a mature spreading oak tree (Quercus robur) | | | RR | aceg | 18382 |
| 121 Mt Barker Rd HAHNDORF | House; Timber-framed house with board cladding, cgi roof with front-facing gables,timber-framed openings with timber doors & timber-framed part multi- paned double-hung sash windows, timber shutters and raised decking with timber railings. | Lot 1 | D1446 | CT 5701/550 | a d | 18383 |
| Pain Rd HAHNDORF | Cottage & slab barn; Cottage has [rendered] walls with cgi gable roof with skillion section to rear, timber-framed openings with timber doors & timber-framed windows, [painted] red-brick chimney [excluding later veranda]. Small barn is timber-framed with vertical slab cladding, cgi gable roof and timber-framed openings with timber doors & timber-framed multi-paned window | Lot 100 | F15310 | CT 5209/585 | a b d | 18385 |

| lane | WILD/0- | LUCAI | nemaye | Flaces |
|------|---------|-------|--------|--------|
| | | | | |

| Property Address | Description and/or Extent of Listed Place | Lot No. or Part Sec | Plan No. | Certificate of Title | Section 23(4) Criteria | Heritage NR |
|---|---|---------------------------|---|--|------------------------------|----------------|
| River Rd HAHNDORF | Willow cottage, fr Wittwer house; Walls constructed of local stone with red-brick dressings, hipped cgi xx gable roof with skillion section to rear, timber-framed openings with timber doors & timber- framed multi-paned casement - double-hung sash windows, red-brick chimneys with coursing to top, and cgi veranda with timber posts | Lot 103 | 64459 | CT 5917/619 | abde | 18386 |
| 24 Victoria St HAHNDORF | Dueball's house; Walls constructed of coursed local stone with cgi gable roof, timber-framed openings with timber doors & timber-framed windows [excluding later enlarged front windows], and red-brick chimneys | Lot 1 | D8028 | CT 5354/277 | a d | 18388 |
| Windsor Ave HAHNDORF | Avenue of English Oaks; Avenue of mature oak trees | | | RR | acdefg | 18389 |
| Windsor Ave cnr Windsor & Schroeder Ave HAHNDORF | Mooney farmhouse, barn, shed & slab outbuilding; Farmhouse: walls constructed of local stone with [rendered] red-brick dressings, hipped cgi roof, timber-framed openings with timber doors & timber- framed double-hung sash windows, red-brick chimneys with coursing to top, and cgi bull-nose veranda with timber posts. Barn & shed: timber frames including saplings & branches, cgi cladding and gable roofs. Timber-slab shed: timber frame, timber-slab cladding and cgi skillion roof | Lot 87 | D71 D71 D71 D71 D71 D71 D71 | CT 5589/736 CT 5589/736 CT 5589/736 CT 5589/736 CT 5589/736 CT 5589/736 | a b d | 18390 |
| Windsor Ave HAHNDORF | House & cottage; House: [rendered] walls with half- hipped cgi roof with skillion section to rear, timber-framed openings with timber doors & timber-framed casement [some replaced with louvres], red-brick chimneys, and raked cgi veranda with timber posts to front and back. Cottage: walls constructed of local stone with red-brick dressings, hipped cgi roof, timber-framed openings with timber doors & timber-framed windows, red- brick chimneys with coursing to top, and raked cgi veranda with timber posts | Lot 1 | D29179 | CT 5609/706 | a b d | 18391 |

| Property Address | Description and/or Extent of Listed Place | Lot No. or Part Sec | Plan No. | Certificate of Title | Section 23(4) Criteria | Heritage NR |
|---------------------------|---|---------------------------|----------|-------------------------|------------------------------|----------------|
| 5 Windsor Ave HAHNDORF | Louise Flierl Mission Museum, fr St Paul's Chruch; [Rendered] walls constructed of local stone including cambered arch over front double doors, with cgi gable roof with gable section to rear, timber-framed openings with timber doors & wide timber- framed lancets | Lot 239 | D82 | CT 5399/850 | abcd | 18392 |
| Church Rd HARROGATE | House, former Bible Christian Chapel; Walls constructed of dark local stone [painted at front] with cut-stone flat-arch voussoirs above openings, cgi gable roof with gable porch to front, and timber-framed openings with timber doors & timber-framed windows | Lot 90 | D31151 | CT 5067/925 | acd | 18407 |
| Harrogate Rd HARROGATE | Harrogate Cemetery; Large open clearing with dozens of stone (mostly marble) gravestones, and some early cast-iron railings, some with low walls or plinths | | H170600 | CT 5881/272 | acde | 18408 |
| Harrogate Rd HARROGATE | Onaunga Farmhouse; Walls constructed of local stone with sand-stone dressings hipped cgi roofs, timber-framed openings, timber doors & timber-framed double-hung sash windows, and red-brick chimneys. | Lot 13 | F160290 | CT 5725/207 | a d | 18409 |
| Mail Rd HARROGATE | Community Hall; Walls constructed of local stone with stone dressings, cgi gable roof with timber bargeboards, and timber-framed openings with timber doors & timber-framed double-hung sash windows | Lot 639 | F211425 | CT 5671/964 | a c d | 18411 |
| 32 Mail Rd HARROGATE | Bremer Cottage (former post office & residence & stable; Former post office & residence: walls constructed of local stone with a hipped cgi roof with skillion section to rear, timber-framed openings with timber doors & timber- framed windows, and cgi veranda with timber posts. Stable - barn: walls constructed of local stone with a cgi gable roof with skillion section to rear and timber- framed openings | Lot 2 | F125459 | CT 5221/979 | abcd | 18410 |

| Property Address | Description and/or Extent of Listed Place | Lot No. or Part Sec | Plan No. | Certificate of Title | Section 23(4) Criteria | Heritage NR |
|----------------------------------|--|---------------------------|--------------------|----------------------------|------------------------------|----------------|
| Pce 96 & 97 Mill Rd HARROGATE | Springfield - house, cottage, barns & tank; House: walls constructed of local stone with red-brick dressings, gable- vented hipped cgi roof with gabled section (kitchen) to rear, timber-framed openings with timber doors & timber- framed double-hung sash windows, red-brick chimneys with coursing to top, and bull- nose cgi return veranda with timber posts. Cottage: walls constructed of local stone with timber lintels, cgi gable roof, and timber-framed openings with timber doors & timber- framed windows. Barns & sheds: walls constructed of local stone with some local- brick dressings, cgi gable roofs, some with skillion sections, and timber-framed openings. Also some timber- framed structures with cgi cladding. Tank: stone tank with cgi roof | Pce 96 Pce 97 | F171072 F171072 | CT 5329/844 CT 5329/844 | abdf | 18418 |
| Snake Gully Rd HARROGATE | Stone farm buildings; Both barns are constructed of local stone with cgi gable roofs, and timber-framed openings with timber doors | | H170600 | CT 5498/864 | abd | 18412 |
| Snake Gully Rd HARROGATE | Burnbrae - house, barn & walls; House with attached original cottage: walls constructed of local stone with parapet gables to original cottage and brick dressings to later house, hipped cgi roof to house and cgi gable to cottage, timber-framed openings with timber doors and timber-framed windows including double-hung sashes to house, red-brick chimneys with coursing to top (house) and stone chimney (original cottage), and hipped concave cgi veranda with timber posts (house), also raked cgi veranda with timber posts to cottage. Barn: walls constructed of local stone with timber lintels, cgi gable roof, and surviving timber detailing, including to openings. Walls: Early dry-stone walling alongside field fencing | | H170600 | CT 5348/349 | a b d | 18433 |

| Property Address | Description and/or Extent of Listed Place | Lot No. or Part Sec | Plan No. | Certificate of Title | Section 23(4) Criteria | Heritage NR |
|---|--|---------------------------|----------|-------------------------|------------------------------|----------------|
| Tungkillo Rd HARROGATE | Appleton Cottage (including bakehouse); [Rendered] walls constructed of local stone with hipped cgi roof with skillion section to rear, timber-framed openings with timber doors & timber-framed windows including casements, red-brick chimneys including chimney to bake-oven, and later continuous raked cgi veranda with timber posts | Lot 6 | F16217 | CT 5310/405 | a b d | 18413 |
| Bassham Rd JUPITER CREEK | Woodlands; House: walls constructed of local stone with [rendered] red-brick dressings, hipped cgi gable roof, timber- framed openings with timber doors & timber-framed double- hung sash windows, [painted] red-brick chimneys, and cgi return bull-nose veranda with timber posts. Barn is constructed of rendered masonry with a steeply- pitched red-painted hipped cgi roof and timber-framed openings | Lot 52 | D55130 | CT 5815/323 | abde | 18355 |
| Brookman Rd Cnr Brookman Rd & Harvey Rds JUPITER CREEK | Foresters House, Kuitpo Headquarters; Walls constructed of local stone with red-brick dressings, hipped cgi roof, timber-framed openings with timber doors & timber- framed double-hung sash windows, and cgi bull-nose return veranda with timber posts | | H105300 | CT 5774/376 | abce | 18434 |
| Concannon Road 'Sand Road JUPITER CREEK | House, fr Hack's house; Stone walls including stone dressings, timber-framed openings, roof timbers and cgi cladding, and some remnant timber windows and doors. Also recovered original stones in nearby piles. | Lot 11 | D48749 | CT 5510/591 | a b e g | 18488 |
| Harper Rd KANGARILLA | Old Hillyfields' farm complex; House 1: walls constructed of coursed local stone with punched dressed stone block quoins, a hipped cgi roof, timber-framed openings with timber doors & timber-framed windows, [painted] red-brick chimneys with coursing to top, and concave cgi return veranda with timber posts. House 2 - servant's quarters: walls constructed of local | Lot 206 | F5207 | CT 5544/32 | a b d | 18519 |

| Property Address | Description and/or Extent of Listed Place | Lot No. or Part Sec | Plan No. | Certificate of Title | Section 23(4) Criteria | Heritage NR |
|--------------------------------------|---|---------------------------|----------|-------------------------|------------------------------|----------------|
| | stone with punched dressed stone block quoins, hipped cgi roof, timber-framed openings with timber doors & timber- framed windows, red-brick chimneys with coursing to top, and cgi veranda with timber posts. Cottage: walls constructed of coursed local stone with red-brick dressings including cambered arches over openings, cgi gable roof, timber-framed openings with timber doors & timber-framed casement windows, [and remains of a later cgi veranda with timber posts.] Stable with attached residence: walls constructed of local stone with red-brick dressings, cgi gable roof, red-brick chimney and some timber detailing. Hay- shed: substantial timber- framed building with trunk posts and structural beams, stone walls to lower section, and cgi gable roof. | | | | | |
| Cook St KANMANTOO | House, fr Wesleyan Methodist Church; Walls constructed of local stone with parapet gable surmounted by base of red- brick dressings including voussoirs over arched openings, cgi gable roof, timber-framed openings with timber doors & timber-framed windows with half-round arches | Lot 107 | D34546 | CT 5082/817 | abcd | 18414 |
| Lot 10 Government Rd KANMANTOO | Farm Complex (Gehriches); Stone walls with cut stone dressings including some parapet gables, cgi gable roofs with skillion section to rear (house), timber-framed openings with timber doors & surviving timber-framed windows, red-brick chimneys, and cgi veranda with timber posts | Lot 10 | F104809 | CT 5156/905 | a b d e | 18416 |

| Property Address | Description and/or Extent of Listed Place | Lot No. or Part Sec | Plan No. | Certificate of Title | Section 23(4) Criteria | Heritage NR |
|----------------------------|---|---------------------------|------------------|----------------------------|------------------------------|----------------|
| Military Rd KANMANTOO | Mills Well barn, fr native Valley coach station, fr creamery; Walls constructed of local stone with red-brick dressings including cambered arches over openings, [Colorbond] gable roof, timber- framed openings with timber doors & timber-framed windows | Lot 50 Lot 51 | D55746 D55746 | CT 5835/153 CT 5835/153 | abcdf | 18417 |
| Mine Rd (off) KANMANTOO | Cottage, fr Miners' Cottage; Walls constructed of local stone with parapet gable with red-brick coping, cgi gable roof with skillion section to rear, timber-framed openings with timber doors & multi- paned timber-framed double- hung sash windows, and red- brick chimneys with coursing to top | Lot 61 | F160800 | CT 5796/815 | a b d e | 18419 |
| Mine Rd (off) KANMANTOO | Cottage, hut & dairy; House: walls constructed of local stone with parapet gable and cgi gable roof, timber-framed openings with timber dors & timber-framed windows, and cgi veranda with timber posts. Hut: timber-framed with timber weatherboard cladding, cgi gable roof with timber-framed openings, timber doors & timber-framed windows, and bull-nose cgi veranda with timber posts. Dairy: walls constructed of local bricks with some weatherboard cladding to gable end, cgi gable roof and timber-framed openings | Lot 131 | F210917 | CT 5768/153 | a b d | 18420 |
| Nursery Rd KANMANTOO | Nursery cottage; [Rendered] walls constructed of local stone with some timber lintels, cgi gable roof with skillion section to side, timber-framed openings with timber doors & timber-framed windows, and stone chimney with coursing to top | Lot 77 | F160816 | CT 5419/529 | a d | 18421 |

| Property Address | Description and/or Extent of Listed Place | Lot No. or Part Sec | Plan No. | Certificate of Title | Section 23(4) Criteria | Heritage NR |
|----------------------------|---|---------------------------|----------|-------------------------|------------------------------|----------------|
| Nursery Rd KANMANTOO | fr St Thomas' Catholic Church, outbuilding & stone wall; Walls constructed of random coursed local stone with red-brick dressings, cgi gable roofs with skillion section to rear, timber-framed openings with timber doors & timber-framed lancet windows. Also stone outbuilding with cgi roof and timber-framed openings, and stone boundary wall | Lot 510 | D37211 | CT 5149/199 | acd | 18422 |
| Plantation Rd KANMANTOO | Crofton-house & farm buildings (hair); 19th-century buildings all have walls constructed of local stone with some timber lintels, cgi roofs, timber-framed openings. Also original timber detailing including timber sections to barns and early cottage. Also stone threshing floor. | Lot 203 | D18253 | CT 5198/972 | a b d e | 18423 |
| Princes Hwy KANMANTOO | Curved stone wall; Wall constructed of local stone along a shallow curve near creek | | H170600 | CT 5632/687 | abc | 18424 |
| Princes Hwy KANMANTOO | House, fr Blacksmith's house; [Rendered] walls constructed of local stone with parapet gables, cgi gable roof with skillion section to rear, timber- framed openings with timber doors & timber-framed windows, red-brick chimneys with coursing to top, and raked cgi veranda with timber posts | Lot 1 | D46231 | CT 5405/781 | a b d | 18425 |
| Princes Hwy KANMANTOO | Kanmantoo PO & Store, fr Kanmantoo Hotel & coach station; Walls constructed of local stone with red-brick dressings, hipped cgi roof, timber-framed openings with timber doors & timber-framed windows, red-brick chimneys with coursing to top, and raked cgi veranda with timber posts | Lot 15 | D54452 | CT 5851/229 | acd | 18426 |

| Property Address | Description and/or Extent of Listed Place | Lot No. or Part Sec | Plan No. | Certificate of Title | Section 23(4) Criteria | Heritage NR |
|----------------------------|--|---------------------------|----------|-------------------------|------------------------------|----------------|
| Princes Hwy KANMANTOO | Kanmantoo Hall, fr school & PM Church; [Rendered] walls constructed of local stone with some timber lintels, cgi gable roof with skillion section to side, timber-framed openings with timber doors & timber- framed windows, and stone chimney with coursing to top | Lot 27 | H170600 | CT 5632/687 | acd | 18427 |
| Princes Hwy KANMANTOO | House, fr Black Dog Inn; [Painted/rendered] walls constructed of local stone with hipped cgi roofs, timber- framed openings with timber doors & several timber-framed windows, red-brick chimneys with coursing to top, and raked cgi veranda, excluding later veranda post modifications. | Lot 63 | D56592 | CT 5845/680 | acd | 18428 |
| Princes Hwy KANMANTOO | Copper Cottage; Walls constructed of local stone with red-brick dressings, cgi gable roof, timber-framed openings with timber doors & timber- framed windows, red-brick chimneys with coursing to top, and raked hipped cgi veranda with timber posts | Lot 74 | F160813 | CT 5436/636 | a d | 18429 |
| Princes Hwy KANMANTOO | Peppertree Lodge, barn & walls, fr Simcocks Store; Walls constructed of coursed local stone with red-brick dressings, hipped cgi roof, timber-framed openings with timber doors & timber-framed windows | Lot 79 | F160818 | CT 5742/714 | abcde | 18430 |
| Princes Hwy KANMANTOO | House & Restaurant, fr Britannia Hotel; [Painted] walls constructed of local stone including brick-detailed parapet to former shop, hipped cgi roofs with hipped section to rear, timber-framed openings with timber doors & timber-framed windows, [painted] chimneys with coursing to top, and cgi verandas with timber posts | Lot 81 | D58630 | CT 5867/842 | acd | 18431 |
| Alston Rd LITTLEHAMPTON | Acorn Cottage; Stone walls with painted dressings, painted red-brick chimney, cgi gable roof, timber-framed openings with timber doors and casement windows. | Lot 96 | F157331 | CT 5373/17 | a b d | 18302 |

| Property Address | Description and/or Extent of Listed Place | Lot No. or Part Sec | Plan No. | Certificate of Title | Section 23(4) Criteria | Heritage NR |
|------------------------------|---|---------------------------|------------------|----------------------------|------------------------------|----------------|
| 32 Baker St LITTLEHAMPTON | Original School Building, Catherine Farcett Hall, Littlehampton Primary School; Walls constructed of local stone with [rendered] dressings, hipped cgi roof, timber-framed openings with timber doors & timber-framed windows, and raked cgi return veranda with timber posts. | Lot 19 | F158808 | CT 5307/63 | ace | 18435 |
| Childs Rd LITTLEHAMPTON | Littlehampton Bricks; Walls and chimneys constructed of local bricks, also metal bracing and surviving timber detailing and cgi roofing. 2 vaulted brick kilns, 3 gable roof structure over kilns (form only, not fabric) and 5 brick chimneys associated with kilns. | Lot 98 | F160275 | CT 5792/221 | acdef | 18436 |
| Fulford Tce LITTLEHAMPTON | St James School & Glebe Land; Stone walls with cut- stone dressings including lancet voussoirs around openings, cgi gable roof, and surviving timber-frames to openings, surviving timber detailing, and metal ties & braces - open space setting of original Glebe land. | Lot 201 Lot 203 | D34435 D34435 | CT 5143/736 CT 5143/736 | acdf | 18305 |
| Nitschke Rd LITTLEHAMPTON | Faversham, house & barn; Stone cottage with cut-stone dressings, cgi gable roof continuing to raked veranda on timber posts and skillion- roofed stone extension to rear, [painted] red-brick chimneys, timber-framed openings with timber doors & timber-framed multi-paned casement windows. Three-level barn- dairy has stone walls with red- brick dressings and free-stone extension, timber lintels over openings, cgi gable roof with skillion to extension, timber- framed openings including timber door and loft window, and timber detailing including stairs to entrance and bargeboards. | Lot 50 | D40990 | CT 5255/796 | a d | 18439 |

| Property Address | Description and/or Extent of Listed Place | Lot No. or Part Sec | Plan No. | Certificate of Title | Section 23(4) Criteria | Heritage NR |
|--|--|---------------------------|----------|-------------------------|------------------------------|----------------|
| Lot 23 Nitschke Rd LITTLEHAMPTON | Glen View, original house, stable & farm buildings; Stone walls with timber lintels & red- brick dressings, cgi hipped and gable roofs, timber- framed openings with timber doors & timber-framed windows (including dormers), redbrick chimneys, stone cellar beneath early cottage, and cgi veranda with timber posts. Excludes recent joinery | Lot 23 | D39561 | CT 5219/378 | a b d | 18438 |
| Lot 7 Nitschke Rd LITTLEHAMPTON | Liebelt Farmhouse & barns; House: walls constructed of local freestone rubble with stone voussoirs over front openings and timber lintels over side ones, also stone slab sills, steeply-pitched half- hipped cgi-covered timber- shingle roof with skillion section to rear, timber-framed openings with timber doors & multi-paned casements, red- brick chimneys with coursing to top, and raked cgi veranda with timber posts. Barns: walls constructed of local freestone rubble with cgi gable roofs, timber-framed openings with timber doors & windows. Tree: substantial river red gum with openings at ground level. | Lot 7 | F157342 | CT 5765/99 | abcdef g | 18437 |
| Lot 51 Norris Rd LITTLEHAMPTON | Dotheboy's Hall; All facades roof and walls supporting the roof. | Lot 51 | D40990 | CT 5255/797 | ade | 16220 |
| Princes Hwy LITTLEHAMPTON | Anembo Park; Large community park including a number of substantial mature river red gums | Lot 4 | F12259 | CT 5488/337 | acdg | 18442 |
| 1 Princes Hwy ITTLEHAMPTON | Rosebank, brick house; Walls constructed of local bricks with hipped cgi roof with skillion section to rear, timber-framed openings with timber doors & timber-framed windows, red- brick chimneys with coursing to top, and hipped bull-nose cgi veranda with timber posts | Lot 40 | F156975 | CT 5770/871 | a d | 18440 |

| TADIE WILD. | 10- LUCAI I | Tentage Flaces |
|-------------|-------------|----------------|
| | | |

| Property Address | Description and/or Extent of Listed Place | Lot No. or Part Sec | Plan No. | Certificate of Title | Section 23(4) Criteria | Heritage NR |
|---------------------------------|--|---------------------------|----------|-------------------------|------------------------------|----------------|
| 2 Princes Hwy LITTLEHAMPTON | House & outbuildings, fr bakery; [Painted] walls with hipped cgi roof, timber-framed openings with timber doors & timber-framed windows, red- brick chimneys with coursing to top, and raked cgi veranda with timber posts. Also stone ruins and walls to rea | Lot 27 | F157262 | CT 5796/870 | abcd | 18441 |
| 13 Princes Hwy LITTLEHAMPTON | Cottage, fr Daly's Cottage (brick with circular chimneys); Walls constructed of local red- brick with cgi gable roof with skillion section to rear, timber- framed openings with timber doors & timber-framed multi- paned casements, circular red-brick chimney, and raked cgi veranda with timber posts | Lot 6 | F4616 | CT 5127/492 | a d | 18444 |
| 15 Princes Hwy LITTLEHAMPTON | Cottage, former school (brick with slate roof); Walls constructed of locally- manufactured bricks with a hipped slate roof, timber- framed openings with timber doors & timber-framed windows, and red-brick chimneys with coursing to top | Lot 7 | F4616 | CT 5494/700 | acd | 18445 |
| 25 Princes Hwy LITTLEHAMPTON | Cottage (German); [Rendered] walls with steeply-pitched hipped cgi roof, timber-framed openings with timber doors & timber-framed windows, red- brick chimney, and raked cgi veranda with timber posts | Lot 101 | D53113 | CT 5977/705 | a d | 18446 |
| 31 Princes Hwy LITTLEHAMPTON | House, fr General Store; [Painted] walls constructed of local bricks, hipped cgi roof, timber-framed openings with timber doors timber-framed windows, and cgi veranda with timber posts | Lot 151 | D45018 | CT 5359/946 | acd | 18447 |

| Property Address | Description and/or Extent of Listed Place | Lot No. or Part Sec | Plan No. | Certificate of Title | Section 23(4) Criteria | Heritage NR |
|---------------------------------|--|---------------------------|----------|-------------------------|------------------------------|----------------|
| 32 Princes Hwy LITTLEHAMPTON | House, fr church & school; Walls constructed of local stone with stone dressings including voussoirs over half- round windows, also some brick walls to later sections, cgi gable roof with gabled section to rear, timber-framed openings with timber doors & timber-framed windows including multi-paned windows with half-round arches, red- brick chimneys with coursing to top, and later bull-nose return cgi veranda with timber posts | Lot 371 | D63363 | CT 5907/959 | acd | 18448 |
| 38 Princes Hwy LITTLEHAMPTON | Cottage (stone); Walls constructed of local stone with parapet gable and [some rendering], gable roofs [excluding zincalume tile- profile cladding], timber- framed openings with timber doors & timber-framed double- hung sash windows, red-brick chimneys with coursing to top, and raked cgi veranda to recessed section of residence [excluding zincalume tile- profile cladding]. | Lot 50 | F157273 | CT 5650/597 | a d | 18450 |
| 58 Princes Hwy LITTLEHAMPTON | Church (fr Wesleyan); Walls constructed of local stone with some rendered detailing including parapet gable surmounted by belfry, cgi gable roof with gable porch to front, timber-framed openings with timber doors & timber- framed lancet windows, and date-stone above porch | Lot 336 | F211122 | CT 5782/343 | acdf | 18452 |
| 68 Princes Hwy LITTLEHAMPTON | House, Wycken Rise (slate roof); Walls constructed of local stone with hipped slate roof, timber-framed openings with timber doors & timber- framed windows, red-brick chimneys, and cgi veranda with timber posts. | Lot 56 | F157291 | CT 5633/611 | a d | 18453 |

| Property Address | Description and/or Extent of Listed Place | Lot No. or Part Sec | Plan No. | Certificate of Title | Section 23(4) Criteria | Heritage NR |
|---------------------------------------|---|---------------------------|----------|-------------------------|------------------------------|----------------|
| 70 Princes Hwy LITTLEHAMPTON | Shop & attached res, fr Coppin's store; Walls constructed of local stone with rendered projecting local-brick dressings including cambered arches over openings and two storey parapet, hipped and gabled cgi roofs with skillion section to rear, timber-framed openings with timber doors & timber-framed windows including multi-paned windows, red-brick chimneys with coursing to top, and concave return cgi veranda with timber posts | Lot 57 | F157292 | CT 5423/186 | acdf | 18454 |
| 71-73 Princes Hwy LITTLEHAMPTON | Great Eastern Hotel; [Rendered] walls with cgi gable roof, and timber-framed openings with timber doors & timber-framed windows | Lot 4 | D19908 | CT 5263/241 | acf | 18455 |
| 75 Princes Hwy LITTLEHAMPTON | Peace Memorial Institute; Walls constructed of local stone with red-brick, stone and rendered dressings and detailing, and parapet façade, hipped and gabled tile roof, timber-framed openings with timber doors & timber-framed windows, and stone chimney | Lot 7 | D35161 | CT 5105/420 | acf | 18456 |
| 84 Princes Hwy LITTLEHAMPTON | House; Walls constructed of local stone with hipped cgi roof to rear, timber-framed openings with timber doors & timber-framed windows, red- brick chimneys with coursing to top, and cgi veranda with timber posts | Lot 94 | F171022 | CT 5598/907 | a d | 18457 |
| 85 Princes Hwy LITTLEHAMPTON | Fmr Dwelling (now shop); External form and materials of the symmetrical fronted cottage. | Lot 202 | DP57354 | CT 6099/322 | af | 18750 |
| 96 Princes Hwy LITTLEHAMPTON | House (1920's); Whole of the external form and materials of the bungalow villa and generous allotment setting. | Lot 1 | F4152 | CT 5099/695 | a d | 18752 |
| 102 Princes Hwy LITTLEHAMPTON | House; Whole of the external form and materials of the symmetrical cottage and its generous allotment setting. | Lot 205 | DP1314 | CT 6223/718 | a d | 18754 |

| Property Address | Description and/or Extent of Listed Place | Lot No. or Part Sec | Plan No. | Certificate of Title | Section 23(4) Criteria | Heritage NR |
|----------------------------------|---|---------------------------|----------|-------------------------|------------------------------|----------------|
| 106 Princes Hwy LITTLEHAMPTON | House; Whole of the external form and materials of the symmetrical cottage, Including hedged substantial garden setting, excluding rear additions and outbuildings | Lot 4 | FP148281 | CT 5273/107 | a | 18755 |
| 108 Princes Hwy LITTLEHAMPTON | House (Tudor); Whole of the external form and materials of the Tudor bungalow, including hedged substantial garden setting, excluding rear additions and outbuildings. | Lot 199 & 200 | DP1314 | CT 5509/629 | a d | 18756 |
| 16 West Tce LITTLEHAMPTON | House, Varykino, pioneer house; Walls constructed of local stone with pointed render and projecting rendered dressings, hipped cgi roof, timber-framed openings with timber doors & multi-paned French doors and timber- framed windows, [rendered] red-brick chimneys with coursing to top, and cgi veranda with timber posts | Lot 44 | F157279 | CT 5747/377 | a b d | 18458 |
| 10 William St LITTLEHAMPTON | Coppin's Bush Flora Reserve; Block of land of 0.75 hectares bordered by West Terrace, Fulford Terrace, William Street & Darnley Street. Reserve comprises mature indigenous eucalypts with understorey plants including native wildflowers: acacias, grevilleas & banksias, etc. | Lot 21 | D47457 | CR 5478/831 | acdefg | 18459 |
| Wynyard Ave LITTLEHAMPTON | House, Wynyard; Walls of local freestone with rendered and painted moulded dressings, hipped cgi roof, timber-framed openings with timber doors & timber-framed double-hung sash windows, bay windows, red-brick chimneys, and cgi concave return veranda with posts, brackets and railings. | Lot 7 | D28572 | CT 5214/172 | a d e | 18460 |
| Bugle Range Rd MACCLESFIELD | Bakers Cottage; [Painted] cottage with hipped cgi roof, [painted] chimneys, timber- framed openings with timber doors and windows | Lot 2 | F46087 | CT 5934/872 | a d | 18462 |
| 13 Cunliffe St MACCLESFIELD | Cottage; Walls constructed of local stone with a cgi roof, timber framed openings with timber doors and timber framed casement windows (excluding modern veranda). | Lot 201 | F27814 | CT 5397/683 | a d | 18464 |

| Property Address | Description and/or Extent of Listed Place | Lot No. or Part Sec | Plan No. | Certificate of Title | Section 23(4) Criteria | Heritage NR |
|--------------------------------|--|---------------------------|--------------------|----------------------------|------------------------------|----------------|
| 19 Cunliffe St MACCLESFIELD | House (fr Church Meeting place); Walls constructed of local freestone with hipped cgi roof with skillion section to rear, timber-framed openings with timber doors, timber sills & multi-paned casement windows, [painted] red-brick chimneys. [Significant fabric excludes later veranda & infill] | Lot 91 | F207860 | CT 5464/899 | a d | 18466 |
| 16 Devereux St MACCLESFIELD | Anglican Cemetery & site of original church; Allotment comprising a number of grave sites with grave markers, gravestones and surrounds, including marble and stone headstones, concrete and stone surrounds, and cast-iron railings | Lot 4 | D16634 | CT 5674/749 | ace | 18467 |
| Gemmells Rd MACCLESFIELD | Roadside vegetation adj fr Aboriginal Reserve; Natural avenue of mature indigenous eucalypt on either side of Gemmells Road and adjacent former Aboriginal Reserve | | | RR | a d g | 18468 |
| 1 Lemar Close MACCLESFIELD | Chapel, fr Congregational Chapel; Walls constructed of local stone with cut stone blocks for dressings, including shaped voussoirs over lancets and cambered arches, gable roof with gable-roofed vestry [excluding tiled cladding], timber-framed openings with timber doors & timber-framed lancet windows with detailing. | Lot 156 Lot 158 | T150601 T150601 | CT 5422/981 CT 5422/981 | abcdef | 18478 |
| 5 Luck St MACCLESFIELD | House & fr storeroom; [Painted & rendered] walls with cgi gable roof, timber- framed openings with timber doors & timber-framed windows, red-brick chimney, and continuous raked cgi veranda with timber posts. | Lot 62 | F159739 | CT 5376/150 | a d | 18469 |
| 7 Luck St MACCLESFIELD | House & fr Robinsons Smithy, Tonkin's Store; Walls constructed of local stone with red-brick dressings, hipped cgi roof with skillion section to rear, timber-framed openings with timber doors & timber- framed double-hung sash windows, and concave cgi veranda with timber posts, balustrade, decking and steps | | D23811 | CT 5086/357 | abcde | 18470 |

| Property Address | Description and/or Extent of Listed Place | Lot No. or Part Sec | Plan No. | Certificate of Title | Section 23(4) Criteria | Heritage NR |
|-------------------------------------|---|---------------------------|----------|-------------------------|------------------------------|----------------|
| 9 Luck St MACCLESFIELD | House, fr Shoemaker's shop and residence; Walls constructed of coursed local stone with stone plinth and cellar, tooled block dressings, cgi gable roof with skillion section to rear and curved crest, timber-framed openings with timber doors & timber- framed multi-panel double- hung sash windows, one stone and one red-brick chimney, both with coursing to top, and hipped concave cgi veranda with chimney posts. | Lot 40 | D73597 | CT 5987/795 | abcd | 18471 |
| 22-24 Luck St MACCLESFIELD | Catholic Church of St James the Less; Walls constructed of coursed local stone with rendered dressings, buttresses and plinth, cgi gable roof with skillion section to rear with crosses mounted at each gable summit, timber- framed openings with timber- doors & timber-framed lancet windows | Lot 117 | T150601 | CT 5408/777 | acdef | 18472 |
| 28 Luck St MACCLESFIELD | Cottage; ID 784[Painted & rendered] walls with cgi gable roof, timber-framed openings with timber doors & timber- framed windows, red-brick chimney, and continuous raked cgi veranda with timber posts. | Lot 22 | D879 | CT 5692/737 | a d | 18473 |
| Lot 1 Meadows Rd MACCLESFIELD | Marble House & Ruins; Walls constructed of coursed blocks of local marble with red-brick dressings, hipped cgi roof, timber-framed openings with timber doors & timber-framed double-hung sash windows, red-brick chimneys, and a convex cgi return veranda with timber posts. Also stone ruins. | Lot 1 | F103268 | CT 5130/582 | ad | 18474 |

| Property Address | Description and/or Extent of Listed Place | Lot No. or Part Sec | Plan No. | Certificate of Title | Section 23(4) Criteria | Heritage NR |
|--------------------------------|---|---------------------------|--------------------|----------------------------|------------------------------|----------------|
| 6 Parin St MACCLESFIELD | fr Storeroom (JJ O"Malley); Walls constructed of large squared blocks of coursed local pink stone with [painted] red-brick dressings, hipped cgi roof with skillion section to rear, timber-framed openings with timber doors & timber- framed, multi-paned double- hung sash windows, external stone bake-oven chimney with red-brick stack, also red-brick chimney with coursing, and raked cgi veranda with timber posts | Lot 100 | D51141 | CT 5637/142 | acd | 18475 |
| 7 Parin St MACCLESFIELD | fr General Store (JJ O'Malley); Walls constructed of coursed blocks of local stone with [painted] red-brick dressings, hipped and gabled cgi roofs, timber-framed openings with timber doors & timber-framed casements, French doors and double-hung sash windows, and red-brick chimneys with coursing to top. Also of interest: timber post & rail fencing and tree-trunk trough moved from other farm locations | Lot 154 Lot 152 | T150601 T150601 | CT 5366/732 CT 5366/732 | acd | 18476 |
| Penna Rd MACCLESFIELD | Cemetery & Cemetery Reserve (incl. area of significant native vegetation); Cemetery clearing surrounded by strips of significant indigenous bushland including mature trees and supporting understorey. Cemetery has stone and marble gravestones, some surrounds including cast-iron and metal fencing. | | H150600 H150600 | CR 5764/798 CT 5845/744 | acdeg | 18477 |
| Shady Grove Rd MACCLESFIELD | Farmhouse, Grove Park; Rendered walls constructed of wattle-and-daub with hipped cgi roof, timber-framed openings with timber doors & timber-framed windows, substantial external red-brick chimneys with coursing to top, and raked cgi veranda with timber posts | Lot 806 | H150600 | CT 5361/959 | a d | 18479 |

| Property Address | Description and/or Extent of Listed Place | Lot No. or Part Sec | Plan No. | Certificate of Title | Section 23(4) Criteria | Heritage NR |
|--|--|---------------------------|----------|-------------------------|------------------------------|----------------|
| Shobbrooks Rd MACCLESFIELD | Glenhurst; [Rendered] walls constructed of local stone with red-brick dressings, cgi gable roof with skillion section to rear, timber-framed openings with timber doors & timber- framed double-hung sash windows, & red-brick chimneys. | Lot 5 | F7613 | CT 5442/214 | ade | 18493 |
| Strathalbyn Rd MACCLESFIELD | Willowdene - house & slaughteryard (Yates)(including site of Watermill); Walls constructed of local stone with cgi gable roof, timber-framed openings with timber doors & timber- framed windows, and concave cgi veranda with timber posts. Also stone flagstones and low walls of slaughteryard. | Lot 55 | D54201 | CT 5828/295 | a b d e | 18480 |
| Sturt St MACCLESFIELD | Bridge (now footbridge); Bridge consisting of two free- standing substantial local- stone wall pillars slanting diagonally across river bed, with stone abutments to each end. (Excluding new pedestrian crossing and railings). | | | RR | ac | 18481 |
| Venables St MACCLESFIELD | Road bridge over Angas (stone); Stone arch bridge comprising blocks of local stone for embankments and tunnel, and stone voussoirs around arch | | | RR | acd | 18482 |
| 11 Venables St MACCLESFIELD | House, fr Police Lockup, fr Jack Leonards House; Walls constructed of local stone with cut-stone dressings, hipped cgi roof with skillion section to rear, timber-framed openings with timber panelled doors & timber-framed multi-paned casement windows, red-brick chimneys with coursing to top, and raked cgi veranda with timber posts | Lot 3 | D52179 | CT 5673/19 | a d | 18483 |
| 15 - 19 Venables St MACCLESFIELD | Davenport Square; Public open space including trees. | Lot 163 | TP150601 | CT 5755/679 | acdef | 18484 |

| Property Address | Description and/or Extent of Listed Place | Lot No. or Part Sec | Plan No. | Certificate of Title | Section 23(4) Criteria | Heritage NR |
|--------------------------------|--|---------------------------|----------|-------------------------|------------------------------|----------------|
| 21 Venables St MACCLESFIELD | Yates Cottage (house & fr butchers's shop) & barn(fr smithy); House: walls constructed of [painted] local stone with some brick nogged walls, cgi gable roof with second gabled section to rear, timber-framed openings with timber doors & timber-framed multi-paned double-hung sash windows, red-brick chimneys with coursing to top, and raked cgi veranda with timber posts. Former smithy: walls constructed of local stone with cgi gable roof, timber-framed openings and timber doors and window frames. | Lot 3 | F16745 | CT 5093/244 | a b c d f | 18393 |
| 24 Venables St MACCLESFIELD | St John's Anglican Church (2nd Church); Walls constructed of coursed stone blocks with red-brick dressings, cgi gable roof with skillion and gabled porch, timber-framed openings with timber doors & timber-framed lancet windows | Lot 159 | T150601 | CT 5818/327 | acdf | 18394 |
| 26 Venables St MACCLESFIELD | fr Schoolmaster's House (1898); [Painted] walls constructed of picked local stone with red-brick dressings including projecting coursing, hipped cgi roof with skillion section to rear, timber-framed openings with timber doors & timber-framed double-hung sash windows, red-brick chimneys with coursing to top, and hipped bull-nose cgi veranda with timber posts | Lot 88 | T150601 | CT 5536/313 | a | 18395 |
| 30 Venables St MACCLESFIELD | War Memorial; Marble obelisk including plinth, projecting decorations and inscriptions | Lot 162 | T150601 | CT 5868/907 | ac | 18396 |

| Property Address | Description and/or Extent of Listed Place | Lot No. or Part Sec | Plan No. | Certificate of Title | Section 23(4) Criteria | Heritage NR |
|--------------------------------|--|---------------------------|----------|-------------------------|------------------------------|----------------|
| 30 Venables St MACCLESFIELD | fr School, Outbuilding & oak tree; School: walls constructed of coursed blocks of local pink-stone with stone voussoirs over cambered arch-topped openings, cgi gable roof, timber-framed openings with timber doors & timber-framed multi-paned double-hung sash windows. WC: walls constructed of local stone with red-brick dressings and cgi skillion roof [excluding concrete block walling]. Tree: Mature oak tree to rear of school. | Lot 162 | T150601 | CT 5868/907 | a b c d g | 18397 |
| 31 Venables St MACCLESFIELD | Macclesfield Hotel & shed; Hotel: walls constructed of [painted] local stone and red- brick with cgi gable roof with skillion section to rear, timber- framed openings with timber doors & timber-framed double- hung sash windows, [painted] red-brick chimneys with coursing to top [excluding later veranda]. Outbuilding: walls constructed of local stone with cgi gable roof and timber- framed openings | Lot 14 | D55649 | CT 5860/827 | abcdf | 18398 |
| 32 Venables St MACCLESFIELD | General Store & residence; [Rendered] walls constructed of local stone, cgi gable roof, and timber-framed openings with timber doors & timber- framed windows. | Lot 8 | F105386 | CT 5159/525 | ac | 18399 |
| 33 Venables St MACCLESFIELD | Institute; Walls constructed of local stone including a facade of coursed blocks of dressed freestone, stone plinth, and painted projecting Italianate detailing including moulded coursing, half-round arches with central keystones, parapet and decorative internal pediment, applied rustication, & name and date signs. Building also has a cgi gable roof, timber-framed openings with timber doors & timber-framed sash windows with half-round tops (facade), cambered-arch tops (sides) and projecting sills | Lot 15 | 55649 | CT 5860/828 | acdef | 18400 |

| Property Address | Description and/or Extent of Listed Place | Lot No. or Part Sec | Plan No. | Certificate of Title | Section 23(4) Criteria | Heritage NR |
|--------------------------------|--|---------------------------|----------|-------------------------|------------------------------|----------------|
| 34 Venables St MACCLESFIELD | Mulberry Cottage & former butcher's shop (Bollmeyer, c1862); Separate shop & residence with walls constructed of [painted] local stone with hipped and gabled cgi roofs with skillion section to rear, timber-framed openings with timber doors & timber-framed windows, red- brick chimneys with coursing to top, and cgi verandas with timber posts. Also garage between two buildings with timber panel doors | Lot 67 | F159722 | CT 5257/629 | abcd | 18401 |
| 35 Venables St MACCLESFIELD | fr Dancker shop & residences, Greensleeves Gallery; Stone walls of residence, cottage & shop, slate and cgi roofs, verandas with timber posts, all timber openings including doors and windows, & original roof and ceiling to cottage | Lot 66 | F159743 | CT 5505/531 | adef | 18402 |
| 36 Venables St MACCLESFIELD | Post Office & residence; Walls constructed of coursed local stone with plinth, red-brick dressings, projecting string course including cambered voussoirs to sides, hipped cgi roof, timber-framed openings with timber doors & timber- framed double-hung sash windows, red-brick chimneys with coursing to top, paired dentils to eaves, and raked cgi veranda with timber posts | Lot 170 | F27818 | CT 5236/818 | abcd | 18403 |
| 37 Venables St MACCLESFIELD | fr Store, Telegraph Station & Post Office, Hartley Dixons Store; Walls constructed of coursed local stone with tooled squared blocks and parapet with mouldings to façade, hipped slate roof, timber-framed openings with timber doors & timber-framed multi-paned double-hung sash windows, stone chimneys with red-brick coursing to top, and concave cgi veranda with timber posts | Lot 65 | F159742 | CT 5395/684 | abcde | 18404 |

| Property Address | Description and/or Extent of Listed Place | Lot No. or Part Sec | Plan No. | Certificate of Title | Section 23(4) Criteria | Heritage NR |
|-----------------------------------|--|---------------------------|--------------------|----------------------------|------------------------------|---------------------------|
| 38 Venables St MACCLESFIELD | Brewery and, dwelling and outbuildings; All surviving walls and ruined walls constructed of local stone or stone with red-brick dressings, any surviving timber detailing & cgi roofing | Lot 37 Lot 38 | F159814 F159814 | CT 5302/104 CT 5302/104 | a d e | 18463 18770 |
| | The external form and materials of the symmetrical villa and the stone Stable/Coach house to rear of the-dwelling | | | | | |
| 39 Venables St MACCLESFIELD | House, fr shoemaker's shop (Richard Wallis c1861); Walls constructed of coursed local stone with hipped cgi roof, timber-framed openings with timber doors & timber-framed multi-paned casement windows, red-brick chimneys with coursing to top, and concave cgi veranda with timber posts | Lot 3 | F105355 | CT 5157/726 | a b c d | 18405 |
| 40-42 Venables St MACCLESFIELD | The Three Brothers Arms Hotel & stables(fr Davenport Arms-Goats Head Inn, 1841); Hotel: [rendered] walls constructed of local stone with hipped cgi roofs, timber- framed openings with timber doors & timber-framed windows, red-brick chimneys with coursing to top, and internal stone-lined well. fr stables: walls constructed of local stone with red-brick dressings, cgi roof and timber- framed openings. | Lot 1 | F8527 | CT 5145/866 | a b c d e | 18406 |
| 43-45 Venables St MACCLESFIELD | Hawthorn House, Robinson House Outbuilding and Dwelling, fr Wheelwrights Shop (Marker); External form of the building only. The external form and materials of the late Victorian symmetrical villa | Lot 63 | F159740 | CT 5772/347 | abcd | 18512 18771 |
| 55 Venables St MACCLESFIELD | Cottage; [Painted] walls constructed of local stone with cgi gable roof with skillion section to rear, timber-framed openings with timber doors & timber-framed windows, red- brick chimneys, and an o-gee cgi veranda with timber posts [excluding infill] | Lot 17 | D879 | CT 5069/411 | a d | 18297 |

t

| Property Address | Description and/or Extent of Listed Place | Lot No. or Part Sec | Plan No. | Certificate of Title | Section 23(4) Criteria | Heritage NR |
|-----------------------------------|---|---------------------------|----------|-------------------------|------------------------------|----------------|
| 62-64 Venables St MACCLESFIELD | Cottage; Walls constructed of coursed local stone with hipped cgi roof, timber-framed openings with timber doors & timber-framed windows, and red-brick chimney with coursing to top | Lot 1 | D15137 | CT 5498/997 | a d | 18298 |
| Walker St MACCLESFIELD | House (Haenke); Walls constructed of local stone with timber lintels over openings, cgi gable roof with skillion section to rear, timber-framed openings with timber framed double-hung sash windows, and raked cgi veranda with timber posts | Lot 10 | D20282 | CT 5224/234 | a d | 18514 |
| 2 Watson St MACCLESFIELD | Fairview - house, outbuilding & barn; Walls constructed of local stone with cut stone blocks for dressings, including shaped voussoirs over lancets and cambered arches, gable roof with gable-roofed vestry [excluding tiled cladding], timber-framed openings with timber doors & timber-framed lancet windows with detailing | Lot 1 | F10975 | CT 5143/535 | a b d e | 18515 |
| Yates Lane MACCLESFIELD | Lashbrook - house, barn & remains of cemetery; Stone walls with red-brick dressings, hipped cgi roof (house) and curved cgi roof (barn), timber- framed openings with timber doors & timber-framed double- hung sash windows, & red- brick chimneys. Cemetery: surviving gravestones and railings | Lot 12 | D15590 | CT 5254/451 | a d e | 18516 |
| Gum View Rd MEADOWS | Fingerboard Corner Bridge; Bridge consisting of stone abutments and substantial central slanting girder constructed of coursed local stone [excluding later concrete road overpass] | | | RR | acd | 18518 |
| 5 Mawson Rd MEADOWS | Settlers' cottage; [Rendered] walls with hipped cgi roof with skillion section to rear, timber- framed openings with timber doors & timber-framed multi- paned casement windows, red-brick chimneys with coursing to top, and raked cgi veranda with timber posts | Lot 530 | F5444 | CT 5324/414 | a d | 18521 |

| Property Address | Description and/or Extent of Listed Place | Lot No. or Part Sec | Plan No. | Certificate of Title | Section 23(4) Criteria | Heritage NR |
|----------------------------|---|---------------------------|----------|-------------------------|------------------------------|----------------|
| 33 Mawson Rd MEADOWS | Store & pug-holes fr bakery, Ernest Wright, builder Alexander Caldwell); [Partly- rendered] walls constructed of local stone with red-brick dressings, hipped cgi roof with front-facing gable, timber- framed openings with timber doors & timber-framed windows, red-brick chimneys with coursing to top, and cgi bull-nose veranda with timber posts. Also surviving pug holes to rear of shop and residence | Lot 529 | F5444 | CT 5222/619 | abcd | 18523 |
| 50 Mawson Rd MEADOWS | Shop (bakery)former Schoolmaster's residence; Walls constructed of local stone with red-brick dressings, hipped cgi roof, timber-framed openings with timber doors & timber-framed double-hung sash windows, red-brick chimneys with coursing to top, and cgi bull-nose veranda with timber posts | Lot 13 | F5525 | CT 5319/153 | a d | 18524 |
| 51-53 Mawson Rd MEADOWS | Meadows Memorial Hall, fr SA Farmers' Union Factory; Walls constructed of red-brick with rendered detailing including banding, parapet roof, timber- framed openings and metal ventilators to roof | Lot 857 | F5525 | CT 5841/557 | acdef | 18525 |
| 54 Mawson Rd MEADOWS | fr Institute; [Painted] walls with red-brick dressings and detailing including parapet and moulded coursing, hipped cgi roof, timber-framed openings with timber doors & timber- framed windows, red-brick chimneys with coursing to top, and raked, hipped, cantilevered cgi window hoods with timber detailing | Lot 50 | D58868 | CT 5869/830 | acdf | 18526 |
| 54 Mawson Rd MEADOWS | former Kondoparinga District Council Chambers, to rear of fr Institute; Walls constructed of coursed local stone with [painted] red-brick dressings, cgi gable roof, timber-framed openings with timber doors & timber-framed divided double- hung sash windows, and red- brick chimney with coursing to top | Lot 50 | D58868 | CT 5869/830 | acde | 18527 |

| Property Address | Description and/or Extent of Listed Place | Lot No. or Part Sec | Plan No. | Certificate of Title | Section 23(4) Criteria | Heritage NR |
|-------------------------|--|---------------------------|----------|-------------------------|------------------------------|----------------|
| 56 Mawson Rd MEADOWS | St George's Anglican Church & cemetery; Walls constructed of local stone with stone buttressing and cut-stone dressings to openings, steeply-pitched cgi gable roof with gabled porch to side, timber-framed openings with timber doors & timber-framed lancets with fine detailing and coloured glass, timber barge- boards and crosses at each gable end. | Lot 868 | D50778 | CT 5701/483 | a c d f | 18528 |
| 57 Mawson Rd MEADOWS | House, fr Anglican Rectory; Walls constructed of local stone with red-brick dressings, hipped cgi roof, timber-framed openings with timber doors & timber-framed double-hung sash windows, red-brick chimneys with coursing to top, and cgi bull-nose return veranda with timber posts | Lot 1 | D32009 | CT 5435/617 | a d | 18529 |
| 65 Mawson Rd MEADOWS | Butcher's shop; [Rendered] walls gabled cgi roof (shop) and gable-vented hipped roof (residence), timber-framed openings with timber doors & timber-framed windows, and red-brick chimneys with coursing to top | Lot 852 | F5525 | CT 5499/315 | ac | 18530 |
| 69 Mawson Rd MEADOWS | General store & residence (c1950s); [Rendered] walls including detailed parapet to shop, hipped cgi roofs, timber- framed openings with timber doors & timber-framed windows, and rendered chimney | Lot 850 | F5525 | CT 5213/20 | acd | 18531 |
| 71 Mawson Rd MEADOWS | fr Oddfellows Hall; Walls constructed of local stone with cut-stone dressings including shaped voussoirs over cambered-arch-topped openings and some red-brick detailing to rear, cgi gable roof [excluding later timber detailing to gable], metal ties and braces, timber-framed openings with timber doors & timber-framed multi-paned double-hung sash windows, and red-brick chimney with coursing to top | Lot 849 | F5525 | CT 5519/694 | abcd | 18532 |

| Property Address | Description and/or Extent of Listed Place | Lot No. or Part Sec | Plan No. | Certificate of Title | Section 23(4) Criteria | Heritage NR |
|-------------------------|--|---------------------------|----------|-------------------------|------------------------------|----------------|
| 72 Mawson Rd MEADOWS | Shop & residence; Residence: walls constructed of [painted] brick with cgi gable roof, timber-framed openings with timber doors & timber-framed multi-paned double-hung sash windows, and a raked cgi veranda with timber posts. Shop: walls constructed of red-brick with painted & rendered bands of detailing and moulded parapet with coping, timber-framed openings with timber doors & timber-framed windows (especially original windows) [excluding late roof and veranda]. | Lot 14 | F19500 | CT 5824/450 | acd | 18533 |
| 77 Mawson Rd MEADOWS | School; Walls constructed of coursed local stone with red- brick dressings and parapet to front, cgi gable roof with skillion section to rear, timber- framed openings with timber doors & timber-framed double- hung sash windows, and red- brick chimneys with coursing to top | Lot 846 | F5525 | CT 5531/501 | acd | 18534 |
| 78 Mawson Rd MEADOWS | fr Shop, Post Office & School, & shed; House: Walls constructed of coursed local stone with hipped cgi roof, timber-framed openings with timber doors & timber-framed double-hung sash windows, red-brick chimneys with coursing to top, and later cgi bull-nose veranda with timber posts. Shed: Timber-framed walls comprising substantial timbers with timber-slab and cgi cladding, and cgi gable roof | Lot 14 | F7125 | CT 5245/510 | a b c d | 18535 |
| 79 Mawson Rd MEADOWS | Shops(c1920s); Walls constructed of [painted] red- brick with parapet, cgi roof, timber-framed openings, especially timber-framed shop-front, timber doors & timber-framed windows, and cgi veranda with timber posts | Lot 826 | F5650 | CT 5640/224 | acd | 18536 |
| 81 Mawson Rd MEADOWS | Uniting Church; The external and internal form and fabric of the 1955 church and remnant stone walling of the original church on this site | Lot 10 , | D114024 | CT 6195/250 | b d | 18788 |

l

| Property Address | Description and/or Extent of Listed Place | Lot No. or Part Sec | Plan No. | Certificate of Title | Section 23(4) Criteria | Heritage NR |
|-------------------------|---|---------------------------|----------|-------------------------|------------------------------|----------------|
| 82 Mawson Rd MEADOWS | House (Simpson, 1860s); [Painted] walls constructed of locally-manufactured porous red-bricks (from Potty Smith's brickworks, the pug-holes of which survive at no. 7 Mawson Rd) with some timber lintels to rear, steeply-pliched hipped cgi roof with skillion section to rear, timber-framed openings with timber doors & timber-framed double-hung sash windows to front and casements to side, and raked cgi return veranda with timber posts. | Lot 12 | F7125 | CT 5272/399 | a b d | 18537 |
| 83 Mawson Rd MEADOWS | House & wall; Walls constructed of coursed local stone with red-brick dressings, hipped cgi roof, timber-framed openings with timber doors & timber-framed double-hung sash windows, red-brick chimneys with coursing to top, and raked cgi veranda with timber posts. Also boundary wall constructed of local stone with rounded top and red-brick dressings at entry. | Lot 1 | D21994 | CT 5218/290 | a d | 18538 |
| 85 Mawson Rd MEADOWS | Post Office; Walls constructed of local stone with hipped cgi roof, timber-framed openings with timber doors & timber- framed double-hung sash windows, and red-brick chimneys with coursing to top | lot 3 | D21994 | CT 5162/545 | ac | 18539 |
| 86 Mawson Rd MEADOWS | House, Pair of shops & residences (Murrie, Gadd, Ramsay Bros); Painted] walls constructed of local brick with brick detailing including segmental arches over openings, also brick parapet and projecting coursing and coping to single storey shop, complex cgi roofs with several gables, timber-framed openings with timber doors & timber-framed multi-paned shop and double-hung sash windows, red-brick chimneys with coursing to top, and cgi verandas with timber posts | Lot 84 | F6971 | CT 5185/693 | abcdf | 18540 |

| Property Address | Description and/or Extent of Listed Place | Lot No. or Part Sec | Plan No. | Certificate of Title | Section 23(4) Criteria | Heritage NR |
|---|---|---------------------------|----------|-------------------------|------------------------------|----------------|
| Mawson Rd MEADOWS | War Memorial and Garden; The stone obelisk with numerous inscribed stone plaques including two-tier polished pedestal and tapered rough stone base | Lot 861 | F5525 | CT 5787/342 | a <u>f</u> el | 18779 |
| Mill St (extension) MEADOWS | Wesleyan Methodist Cemetery; Hillside cemetery with several red-gum grave- markers with half-round tops [excluding later metal-frames and bases], stone and marble headstones, timber-picket fencing, and cast-iron railings | Lot 101 | D27339 | CT 3036/19 | abcde | 18544 |
| 10 Mill St MEADOWS | House (Parker); Walls constructed of local stone with hipped cgi roof with skillion section to rear, timber-framed openings with timber doors & timber-framed double-hung sash windows, red-brick chimneys with coursing to top, and cgi return veranda with timber posts | Lot 889 | F5488 | CT 5471/104 | a b d | 18541 |
| 27 Mill St cnr Flaxman St MEADOWS | House & original cottage (Luffman,gardener); Cottage: two-roomed cottage with [rendered] walls, cgi gable roof, timber-framed openings with timber doors & timber- framed windows, and projecting rendered chimney to end wall. House: walls constructed of coursed blocks of local stone with [painted] red-brick dressings, vented- gable hipped cgi roof, timber- framed openings with timber doors & timber-framed double- hung sash windows, and raked cgi return veranda with timber posts | Lot 16 | F19500 | CT 5077/641 | a b d | 18542 |
| 31 Mill St MEADOWS | House(timber-frame, Haddock, Sam Smith); Timber-framed cottage with cladding of upright timber panels, hipped cgi roof, timber-framed openings with timber doors & timber-framed multi-paned casement windows, and raked cgi veranda with timber posts | Lot 8 | F7125 | CT 5313/202 | a d | 18543 |

1

| Property Address | Description and/or Extent of Listed Place | Lot No. or Part Sec | Plan No. | Certificate of Title | Section 23(4) Criteria | Heritage NR |
|---|--|---------------------------|----------------|----------------------------|------------------------------|----------------|
| Adelaide Rd - Pridmore Tce MOUNT BARKER | VR pillar box; Victorian letterbox comprising a fluted cast-iron pillar with moulded plinth and entablature, cast- iron door and letter shute, moulded 'VR' lettering, and shallow conical cap. | | | RR | a d | 18545 |
| 28-30 Adelaide Rd MOUNT BARKER | Cottages; All facades, veranda, roof and walls supporting the roof. | Lot 50 | D56299 | CT 5865/503 | a d | 16121 |
| 40-42 Adelaide Rd MOUNT BARKER | Former Primary School; Two buildings, all facades, roofs, and walls supporting the roofs. | Lot 439 Lot 440 | F9985 F9985 | CT 5550/381 CT 5550/381 | acdf | 16188 |
| 43 Adelaide Rd MOUNT BARKER | House, Oakfield (McFarlane) & Bunya Pine Tree; [Rendered] walls with hipped slate roof, timber-framed openings with timber doors & timber-framed double-hung sash windows with colonial glazing bars, [rendered] red- brick chimneys with coursing to top, and concave cgi return veranda with timber posts & railings, and cast-iron lace brackets. | Lot 1 | D25937 | CT 5859/811 | a b d e f g | 18547 |
| 46 Adelaide Rd MOUNT BARKER | Cottage; All facades, veranda, roof and walls supporting the roof. | Lot 49 | F160226 | CT 5662/913 | a d | 16124 |
| 50 Adelaide Rd MOUNT BARKER | Cottage; All facades, veranda, roof and walls supporting the roof. | Lot 91 | F206866 | CT 5430/687 | a d | 16125 |
| 1 Albert Rd MOUNT BARKER | Former Shop and former dwelling: The external form and materials of the former shop and former dwelling | Lot 32, | F160209 | CT 5540/551 | а | 18796 |
| 6 Albert Place MOUNT BARKER | fr Store & barn (Heinrich's House); Two buildings, all facades, veranda, roofs and walls supporting the roofs. | Lot 272 | D20302 | CT 5109/650 | ade | 16126 |
| 13 Albert Rd MOUNT BARKER | House; The external form and materials of the weatherboard clad cottage | Lot 43 | DP 1353 | CT 5656/211 | d | 18801 |
| 1/17 Albert Rd MOUNT BARKER | House; External form and materials of the symmetrical cottage. | Lot 1 | CP 20927 | CT 5849/604 | ad | 18803 |
| 9 Alexandrina Rd MOUNT BARKER | House; External form and materials of the double fronted cottage. | Lot 2 | F14777 | CT 5333/708 | ad | 18813 |
| | House; External form and materials of the double fronted cottage. | Lot 102 | D41074 | CT 5245/919 | ade | 18814 |

| Property Address | Description and/or Extent of Listed Place | Lot No. or Part Sec | Plan No. | Certificate of Title | Section 23(4) Criteria | Heritage NR |
|--|--|---------------------------|------------------|----------------------------|------------------------------|---------------------|
| 14 Benjamin Way MOUNT BARKER | Uplands House & Oaktrees; All facades, veranda, balcony, roof and walls supporting the roof - oak trees. | Lot 44 | F159921 | CT 5498/67 | adeg | <mark>1612</mark> 7 |
| Bollen Rd MOUNT BARKER | House & fr Cemetery Fairfield (Regency Farm, May); Walls constructed of local stone with hipped cgi gable roof, timber- framed openings with timber doors & timber-framed windows, red-brick chimneys with coursing to top, and raked cgi return veranda with timber posts. Also concrete and stone monument with inlaid plaque and surviving fragments of Quaker cemetery headstones | Lot 2 | D60056 | CT 5899/440 | a b d e | 18549 |
| 5 Cameron Rd MOUNT BARKER | House; Walls constructed of local stone with [painted] red- brick dressings, cgi gable roof, timber-framed openings with timber doors & timber-framed double-hung sash windows, and red-brick chimneys with coursing to top | Lot 407 | F9805 | CT 5655/382 | a d f | 18550 |
| 7 Cameron Rd MOUNT BARKER | Edwardian House; External form and materials of the symmetrical dwelling also including basement | Lot 4 | D120857 | CT 6220/931 | a d | 18815 |
| 15 Cameron Rd MOUNT BARKER | Elm Cottage; The external form and materials of the symmetrical cottage, including skillion form at the rear. | Lot 90 | F160267 | CT 5292/720 | a d | 18818 |
| 18 & 18a Cameron Rd MOUNT BARKER | Nephalist House; All facades, veranda, roof and walls supporting the roof. | Lot 11 Lot 12 | D35168 D35168 | CT 5095/808 CT 5095/809 | a d | 16191 |
| 19 Cameron Rd MOUNT BARKER | Edwardian House; External form and materials of the double-fronted symmetrical dwelling. Excluding later additions to the rear of the main dwelling. | Lot 78 | F160255 | CT 5898/403 | a d | 18819 |
| | Edwardian House; External form and materials of the double fronted symmetrical dwelling. Excluding outbuildings and later additions. | Lot 5 & 6 | D1115 | CT 5252/25 | a d | 18820 |
| 24 Cameron Rd MOUNT BARKER | Von Doussa Clubhouse; All facades, roof and walls supporting the roof. | Lot 7 | D8304 | CT 5307/25 | ade | 16190 |

| Property Address | Description and/or Extent of Listed Place | Lot No. or Part Sec | Plan No. | Certificate of Title | Section 23(4) Criteria | Heritage NR |
|--|---|---------------------------|----------|-------------------------|------------------------------|----------------|
| 25 Cameron Rd MOUNT BARKER | Rose Meryon Cottage; All facades, veranda, roof and walls supporting the roof. | Lot 7 | D28052 | CT 5239/295 | ac | 16128 |
| 27 Cameron Rd MOUNT BARKER | House, Applewood; External form and materials of the double fronted symmetrical dwelling. | Lot 11 | D19248 | CT 5099/753 | ad | 18821 |
| 1 Canberra Rd MOUNT BARKER | House; Walls constructed of local stone with red-brick dressings, hipped cgi gable roof with front-facing gable, timber-framed openings with timber doors & timber-framed double-hung sash windows, [painted] red-brick chimneys with coursing to top, and cgi veranda with timber posts | Lot 43 | F11918 | CT 5207/91 | adf | 18551 |
| Daddow Rd MOUNT BARKER | Former Catholic Presbytery (incorporating Father O'Brien's Hut & fr Josephine's Convent to the rear.); Two buildings, all facades, veranda, balcony, roofs and walls supporting the roofs. | Lot 3 | D35084 | CT 5108/664 | adef | 16129 |
| Daddow Rd MOUNT BARKER | Catholic Cemetery; Large cemetery comprising stone and marble head-stones and crosses, and some graves surrounds including cast-iron railings. [Some of had-stone have been relocated to a row adjacent path above former manse. | Piece 2 | D35084 | CT 5108/665 | acde | 18553 |
| Druids Ave (road reserve between Adelaide Road and Cameron Road) MOUNT BARKER | Oak Trees; Avenue of 46 English Oak Trees (Quercus Robur) located approximately 0.5 to 2 metres from kerb. All such trees with a trunk diameter exceeding 300 mm at ground level. | | | RR | acde | 16193 |
| 1 Druids Ave MOUNT BARKER | House; External form and materials of the stone cottage. | Lot 200 | D73589 | CT 5985/249 | a | 18627 |
| 7 Druids Ave MOUNT BARKER | House, St Leonard's; All facades, veranda, balcony, roof, walls supporting the roof and internal cedar staircase. | Lot 65 | F160242 | CT 5586/288 | acde | 16130 |
| 7a Druids Ave MOUNT BARKER | Fr Teakle's Corner Store; All facades, veranda, roof and walls supporting the roof. | Lot 1 | D22463 | CT 5104/170 | acd | 16131 |

| Property Address | Description and/or Extent of Listed Place | Lot No. or Part Sec | Plan No. | Certificate of Title | Section 23(4) Criteria | Heritage NR |
|----------------------------------|---|---------------------------|-----------------|----------------------------|------------------------------|--------------------|
| 11 Druids Ave MOUNT BARKER | Dumas House; All facades, roof, walls supporting the roof and mature English Oak tree (Quercus Robur) located approximately 10 metres to the north of the dwelling. | Lot 68 | F160245 | CT 5520/13 | aefg | 16132 |
| 13 Druids Ave MOUNT BARKER | Worker's Cottage; All facades, veranda, roof and walls supporting the roof. | Lot 5 | F105535 | CT 5161/577 | a d | <mark>16133</mark> |
| 6/ 15 Druids Ave MOUNT BARKER | Salem Cottages; All facades, veranda, roof and walls supporting the roof. | | S6059 | CT 5027/459 | abcde | 16199 |
| 5/ 15 Druids Ave MOUNT BARKER | Salem Cottages; All facades, veranda, roof and walls supporting the roof. | | S6058 | CT 5027/458 | abcde | 16198 |
| 4/ 15 Druids Ave MOUNT BARKER | Salem Cottages; All facades, veranda, roof and walls supporting the roof. | | S6057 | CT 5027/457 | abcde | 16197 |
| 3/ 15 Druids Ave MOUNT BARKER | Salem Cottages; All facades, veranda, roof and walls supporting the roof. | | S6056 | CT 5027/456 | abcde | 16196 |
| 2/ 15 Druids Ave MOUNT BARKER | Salem Cottages; All facades, veranda, roof and walls supporting the roof. | | S6055 | CT 5791/129 | abcde | 16195 |
| 1/ 15 Druids Ave MOUNT BARKER | Salem Cottages; All facades, veranda, roof and walls supporting the roof. | | S6054 | CT 5633/45 | abcde | 16194 |
| 7/ 15 Druids Ave MOUNT BARKER | Salem Cottages; All facades, veranda, roof and walls supporting the roof. | | S6060 | CT 5849/506 | abcde | 16200 |
| 2 Dutton Rd MOUNT BARKER | Former Railway Station Group, station, shed, tank & standpipe; All facades, veranda, roof and walls supporting the roof of the station building and all stone walls and supporting roof structure of the goods shed. | Lot 8 Lot 504 | D27201 F9987 | CT 5748/120 CT 5750/636 | acdef | 16201 |

| Property Address | Description and/or Extent of Listed Place | Lot No. or Part Sec | Plan No. | Certificate of Title | Section 23(4) Criteria | Heritage NR |
|--|---|---------------------------|----------|---|------------------------------|-------------------|
| 71 East Parkway MOUNT BARKER | Parkindula - House; House: walls constructed of local stone with stone and red-brick dressings, some rendered, hipped cgi roof with gables to front including eaves detailing, capitals, and finials; and triangular vents in roof, timber- framed openings with timber doors & timber-framed windows, round-topped louvred ventilators to gable, projecting bay windows with timber-framed divided double- hung sash windows with keystones above, rendered red-brick chimneys with moulded coursing to top, and concave cgi veranda with timber posts. | Lot 6789 | DP112861 | CT 6175/277 | a b c d g | 18823 |
| Exhibition Rd MOUNT BARKER | An avenue of street trees; -An avenue of mature London Plane trees to both sides of Exhibition Road. | | | Council verge from 4-17 Exhibition Road. | g | 18642 |
| 11 Exhibition Rd MOUNT BARKER | Cottage; External form and materials of the double fronted cottage | Lot 11 | D1185 | CT 5357/420 | a d | 1863 4 |
| Fidler Lane MOUNT BARKER | Avenue of Indigenous Trees; Avenue of mature indigenous trees to either side of Fidler Lane. | | | RR | abdef | 18694 |
| Fidler Lane - Wellington Rd MOUNT BARKER | Old Barker Homestead; Walls constructed of local stone with hipped cgi roof, timber-framed openings with timber doors & timber-framed double-hung sash windows, red-brick chimneys with coursing to top, and cgi return veranda with timber posts. | Lot 22 | 160099 | CT 5524/26 | acdeg | 18695 |
| 2 Fletcher Rd MOUNT BARKER | House; External form and materials of the villa-style dwelling. | Lot 3 | D70399 | CT 5998/463 | a d | 18643 |
| Gawler St Rd reserve MOUNT BARKER | Road bridge + adjacent pedestrian bridge; Stone work on road bridge, including walls and abutments, original cast iron arches under pedestrian bridge. | | | RR | acd | 18557 |

I

| Property Address | Description and/or Extent of Listed Place | Lot No. or Part Sec | Plan No. | Certificate of Title | Section 23(4) Criteria | Heritage NR |
|----------------------------------|--|---------------------------|----------|-------------------------|------------------------------|----------------|
| 13 Gawler St MOUNT BARKER | Shop, Real estate agency, The Professionals; Original masonry walls (excluding render, paintwork and cladding), cgi gable roof, timber-framed shop-front including doors, early parapet (most of which survives beneath cladding), and cgi concave veranda with timber posts and carved timber fascia detailing [excluding late-20th- century parapet and cladding]. | Lot 327 | F9803 | CT 5334/100 | a c | 18558 |
| 16 Gawler St MOUNT BARKER | Bank; All facades, roof and walls supporting the roof. | Lot 251 | F9509 | CT 5750/945 | acd | 16134 |
| 23-23a Gawler St MOUNT BARKER | Shops (2) & Outbuildings, Simply style & Shoex; Stone facade including classical detailing, parapet, timber- framed windows and doors, early-20th-century bull-nose veranda with timber posts. Also 19th-century stone walls and outbuildings to the rear of the property, adjacent Bonnar Lane | Lot 348 | F9803 | CT 5381/383 | acd | 18559 |
| 1/24 Gawler St MOUNT BARKER | Grace cottage, shop + café; The external form and materials of the double fronted symmetrical, former residence. | Lot 16 | D29231 | CT 5128/322 | а | 18651 |
| 25 Gawler St MOUNT BARKER | Shop, clothing shop, That's me; All original masonry including parapet; cgi roof; 1880s veranda with timber posts and detailing; timber- frames to openings and original timber windows and doors | Lot 501 | F13281 | CT 5395/248 | a c d | 18560 |
| 27-27a Gawler St MOUNT BARKER | Shop, Townsend Jewellers; All original masonry; cgi roof; 1880s veranda with timber posts and detailing; timber- frames to openings and original timber windows and doors | Lot 350 | F9803 | CT 5858/741 | acd | 18561 |
| 29 Gawler St MOUNT BARKER | Office, Nitschke; All original masonry including parapet; cgi roof; early-20th-century veranda with cast-iron detailing; timber-frames to openings and original timber windows and doors, and early- 20th-century shop-front including tiles. | Lot 352 | F9803 | CT 5874/579 | acd | 18562 |

| Property Address | Description and/or Extent of Listed Place | Lot No. or Part Sec | Plan No. | Certificate of Title | Section 23(4) Criteria | Heritage NR |
|---------------------------------|---|---------------------------|------------------|----------------------------|------------------------------|----------------|
| 30-32 Gawler St MOUNT BARKER | Mt Barker Hotel, cottage & barn; All 19th-century stonework and brickwork (walls and detailing to hotel, hotel extensions, cottage and coach house), cgi roofs, chimneys (although altered), surviving original timber- framed openings, and 19th- century timber doors and windows | Lot 1 | D21661 | CT 5876/5 | acdef | 18563 |
| 31 Gawler St MOUNT BARKER | Office, (Daw's Shop); All facades, veranda, balcony, roof and walls supporting the roofs. | Unit 2 | S10741 | CT 5000/720 | a d e | 16203 |
| 34-38 Gawler St MOUNT BARKER | Institute; All facades, roof and walls supporting the roof. | Lot 284 Lot 285 | F9787 F9787 | CT 5210/965 CT 5210/966 | abcd | 16204 |
| 37 Gawler St MOUNT BARKER | Shop, Bedroom Mazurka; Stone and brick walls dating from c1850s and early 20th- century, surviving timber lintels, timber frames to openings and early doors and windows. The timber-framed cgi-clad shed to rear of shop is contributory. | Part 370 | F9804 | CT 5951/485 | acd | 18565 |
| 40 Gawler St MOUNT BARKER | Shop, Inland Surf & Denim; Original masonry walls to shopfront and rear barn-grain- store, parapet, cgi roof, cgi convex veranda with timber posts | Lot 3 | F15872 | CT 5231/107 | acd | 18566 |
| 45-47 Gawler St MOUNT BARKER | Shop; Any surviving original masonry, cgi roof, red-brick chimneys, hipped cgi veranda with timber posts and balustrade, timber frames to openings and timber doors and windows (upper level | Lot 403 | D49856 | CT 5560/800 | ac | 18568 |
| 48-52 Gawler St MOUNT BARKER | Bank & Offices; All facades, roof and walls supporting the roof. | Lot 100 Lot 101 | D20881 D20881 | CT 5165/462 CT 5165/462 | acdf | 16206 |
| 54-58 Gawler St MOUNT BARKER | Offices, former 1914 post office; The external form and materials of this Federation Free Classical style building including its ornamental façade and gabled main roof including brick capping and pairs of narrow roof ventilators to gables. | Lot 11 | D12262 | CT 5440/532 | c d | 18653 |

| Property Address | Description and/or Extent of Listed Place | Lot No. or Part Sec | Plan No. | Certificate of Title | Section 23(4) Criteria | Heritage NR |
|--|---|---------------------------|----------------|----------------------------|------------------------------|----------------|
| 65-67-Gawler-St MOUNT-BARKER | Retail shops, fr stockyard building: The external form and materials of the 1958 office building. Including steel framed windows and verandah evident in early photographs of the building. Excluding addition of similar scale, constructed to the east of the main building. | Lot 1 | F15423 | CT 5128/774 | a b | 18654 |
| 71 Gawler St MOUNT BARKER | Shop, Former 'Courier' Office; All facades, roof and walls supporting the roof. | Lot 412 Lot 412 | F9805 F9805 | CT 5883/583 CT 5883/852 | acde | 16135 |
| Hack St , River Reserve MOUNT BARKER | Pedestrian Bridge; Bridge constructed of riveted iron girders for span (with later path and railings). | | | | acd | 18571 |
| 7 Hack St MOUNT BARKER | Cottage; All facades, veranda, roof and walls supporting the roof. | Lot 31 | F1041 | CT 5183/252 | a d | 16136 |
| 9 Hack St MOUNT BARKER | Cottage; All facades, veranda, roof and walls supporting the roof. | Lot <mark>3</mark> 0 | F1041 | CT 5087/501 | ad | 16137 |
| 11 Hack St MOUNT BARKER | Cottage; Walls constructed of local stone with cgi gable roof with skillion section to rear, timber-framed openings with timber doors & timber-framed windows, red-brick chimneys with coursing to top, and raked cgi veranda with timber posts | Lot 29 | F1041 | CT 5454/125 | a d | 18572 |
| 21 Hack St MOUNT BARKER | Cottage; [Rendered] walls constructed of local stone with cgi gable roof with skillion section to rear, timber-framed openings with timber doors & timber-framed double-hung sash windows to front and casements to rear, red-brick chimneys with coursing to top, and convex cgi veranda with timber posts and later central gablet with finial | Lot 7 | F1041 | CT 5681/393 | a d | 18573 |
| 25 Hack St MOUNT BARKER | Cottage; [Rendered] walls constructed of local stone with hipped roof [excluding modern tile cladding], timber-framed openings with timber doors & timber-framed windows, red- brick chimneys with coursing to top, and raked cgi veranda with timber posts. | Lot 5 | F1041 | CT 5150/697 | a d | 18574 |

| Property Address | Description and/or Extent of Listed Place | Lot No. or Part Sec | Plan No. | Certificate of Title | Section 23(4) Criteria | Heritage NR |
|--|---|---|---|--|------------------------------|----------------|
| 27 Hack St MOUNT BARKER | Cottage; Walls constructed of [painted] local stone with red- brick dressings, hipped cgi roof with front-facing gable, timber-framed openings with timber doors & timber-framed double-hung sash windows, [painted] red-brick chimneys with coursing to top, and cgi veranda with timber posts | Lot 4 | F1041 | CT 5329/511 | a d | 18575 |
| 12 Hampden Rd MOUNT BARKER | Cottage; [Painted] walls constructed of local stone with cgi gable roof with skillion section to rear, and timber- framed openings with timber doors & timber-framed windows | Lot 116 | F9189 | CT 5075/497 | a d | 18577 |
| 39 Hampden Rd MOUNT BARKER | House; Walls constructed of coursed blocks of local stone with red-brick dressings, hipped cgi roof, timber-framed openings with timber doors & timber-framed double-hung sash windows, [painted] red- brick chimneys with coursing to top, and cgi veranda with timber posts and cast-iron detailing | Lot 44 | F9179 | CT 5798/890 | a d | 18578 |
| 14-16 Hawthorn Rd MOUNT BARKER | House, Adlooka & Hedge; All facades, veranda, roof and walls supporting the roof. | Lot 48 | F11918 | CT 5478/413 | ade | 16208 |
| 18 Hawthorn Rd MOUNT BARKER | Hawthorn Farm; All facades, veranda, roof and walls supporting the roof. | Lot 101 | F218937 | CT 5916/394 | adef | 16209 |
| Howard Lane MOUNT BARKER | Von Doussa Memorial; Granite obelisk memorial with inscribed stone plaque on one side. | Lot 4 <u>6</u> 2 | Ð <u>F160139</u> 160189 | CT 6207/225827/ 279 | e | 18659 |
| 1 Hutchinson St MOUNT BARKER | Thornton, house, fence & front garden; All facades, veranda, roof and walls supporting the roof of the dwelling, front fence of stone, brick and wrought iron, gate and garden between front fence and dwelling. | Lot 86 | F160263 | CT 5700/321 | adef | 16138 |
| 22-28 Hutchinson St MOUNT BARKER | Former Baptist Church; All facades, roof and walls supporting the roof. | Lot 2 Lot 9 Lot 358 Lot 359 Lot 361 | F9804 F9804 F9804 F9804 F9804 | CT 5407/643 CT 5407/643 CT 5407/643 CT 5407/643 CT 5407/643 CT 5407/643 | abcf | 16212 |
| 29 Hutchinson St MOUNT BARKER | Freemason's Building, former Primitive Methodist Chapel; All facades, roof and walls supporting the roof. | Lot 384 | F9804 | CT 5116/915 | abcdef | 16139 |

| Property Address | Description and/or Extent of Listed Place | Lot No. or Part Sec | Plan No. | Certificate of Title | Section 23(4) Criteria | Heritage NR |
|---|--|---------------------------|----------|-------------------------|------------------------------|----------------|
| 38 Hutchinson St MOUNT BARKER | St Andrews Church; All facades, roof and walls supporting the roof. | Lot 2 | F15872 | CT 5483/225 | abcdef | 16213 |
| 44 Hutchinson St MOUNT BARKER | Christ Church; All facades, roof and walls supporting the roof. | | D9787 | CT 5796/760 | abcdef | 16214 |
| 47 Hutchinson St (cnr Mann St) MOUNT BARKER | fr Methodist Kindergarten; Red-brick walls including detailing; cgi roofs; timber detailing including bargeboards and veranda friezes, posts and brackets; timber frames to openings; timber windows and doors; projecting coping, and drip- moulds over lancet windows; identifying label to gable (including drip-mould); stone perimeter wall; and cast-iron fencing | Lot 189 | F9336 | CT 5201/481 | acde | 18581 |
| 66 Hutchinson St MOUNT BARKER | Semi-detached cottage; [Rendered] walls constructed of local stone with cgi gable roof, timber-framed openings with timber doors & timber- framed casement windows, red-brick chimneys with coursing to top, and raked cgi veranda with timber posts | Lot 147 | F9188 | CT 5087/745 | a b | 18583 |
| Kia Ora St , River Reserve MOUNT BARKER | River Red Gum, site of first service; Significant mature (several-hundred-year-old) river red gum tree including truck, branches and foliage. [Excluding plaque, which should have been erected near to the tree rather than into the tree | | | | abcdeg | 18585 |
| 15 Knott St MOUNT BARKER | House, timber shingle roof; [Rendered] walls with hipped cgi roof [over original timber shingles], timber-framed openings with timber doors & timber-framed windows, [painted] red-brick chimneys with coursing to top, and later raked cgi veranda with timber posts | Lot 2 | D31920 | CT 5421/690 | a b d | 18586 |
| 1 Maldon St MOUNT BARKER | Barker Memorial; Monument comprising marble obelisk on rusticated granite plinth, including inscriptions | Lot 67 | D4468 | CT 5539/480 | ae | 18590 |
| Mann St MOUNT BARKER | Avenue of elms; All surviving mature elm trees in original avenue | | | RR | a g | 18591 |

| Property Address | Description and/or Extent of Listed Place | Lot No. or Part Sec | Plan No. | Certificate of Title | Section 23(4) Criteria | Heritage NR |
|--|--|---------------------------|----------------|---|------------------------------|----------------|
| Mann St , Council Reserve MOUNT BARKER | War memorial; Marble obelisk with carved sculpture of soldier to top, inscribed marble slabs to centre, and coursed granite steps as plinth. Also timber flagpole to rear. | | | RR | ace | 18592 |
| 1 Mann St , (cnr Gawler St) MOUNT BARKER | fr Stationmaster's House; Original masonry including stone walls, brick dressings and detailing, hipped cgi roof, hipped bull-nose veranda including posts and detailing, red-brick chimneys, and timber frames to openings including timber doors and double-hung sash windows. | Lot 1 | F15685 | CT 5474/846 | a d | 18593 |
| 5 Mann St MOUNT BARKER | Catholic Church; All facades, roof and walls supporting the roof. | Lot 414 | F9805 | CT 5358/169 | acdf | 16140 |
| 8 Mann St MOUNT BARKER | CWA Hall; All facades, roof and walls supporting the roof. | Lot 306 | F9787 | CT 5820/187 | ac | 16215 |
| 10 Mann St MOUNT BARKER | Former Council Chambers; All facades, roof and walls supporting the roof. | Lot 298 | F9787 | CT 5824/506 | acd | 16141 |
| 11 Mann St MOUNT BARKER | House; Original stone walls with stone dressings, original timber detailing, timber frames to openings, timber windows and doors,rendered chimneys, and timber picket fence. There is an extension to the original house dating from 1956. | Lot 194 | F9336 | CT 5314/525 | a b d | 18595 |
| 13 Mann St - 47 Hutchinson St MOUNT BARKER | Dunn Memorial Church Hall, Belltower & fence; Original 1851 Chapel, mid19th century two storey stone, addition to rear of chapel and bell tower, constructed of red brick with render "early English detailing" and a tiled gable roof with timber barge boards and louvres. Fencing includes stone walls with stone coping and cast iron infill. Excludes later additions to Church Hall. | Lot 189 Lot 190 | F9336 F9336 | CT 5831/730 CT 5831/730 CT 5201/481 | abcd | 18594 |

| Property Address | Description and/or Extent of Listed Place | Lot No. or Part Sec | Plan No. | Certificate of Title | Section 23(4) Criteria | Heritage NR |
|--|---|---------------------------|----------------|----------------------------|------------------------------|---------------------------|
| 31 Mann St MOUNT BARKER | Croquet Club; All original fabric including timber frame. timber detailing, weatherboard cladding, cgi louvre roof with added gable and skillion, timber bargeboards, and original windows Club house; External walls supporting the corrugated iron gable roof of the early shelter shed structure and its surrounding sports green setting. | Lot 11 | F19499 | CT 5866/962 | acd ac<u>f</u> | 18596 18848 |
| 46 Mann St MOUNT BARKER | Anglican Rectory; Red-brick walls, all original masonry and timber detailing, red-brick chimneys, varied cgi roofs, veranda with timber detailing, timber frames to openings and all original timber windows and doors | Lot 292 Lot 293 | D9787 D9787 | CT 5535/421 CT 5535/421 | a d | 18597 |
| 5 McLaren St MOUNT BARKER | Mill cottage; The external form and detailing of the substantial villa dwelling. | Lot 1 | F103503 | CT 5133/702 | a <u>e</u> b | 18845 |
| 7 McLaren St MOUNT BARKER | Mill cottage (Dunn); Walls constructed of coursed local stone with red-brick dressings, cgi gable roof with skillion section to rear, timber-framed openings with timber doors & timber-framed double-hung sash windows, red-brick chimneys with coursing to top, and raked cgi veranda with timber posts | Lot 100 | F16729 | CT 5460/713 | a b d | 18587 |
| 8 McLaren St MOUNT BARKER | Mill cottage (Dunn); [Painted] walls, cgi gable roof with skillion section to rear, timber- framed openings with timber doors & timber-framed windows, [painted] red-brick chimneys with coursing to top, and raked cgi veranda with timber posts | Lot 71 | F160248 | CT 5832/551 | a b d | 18588 |
| 32 McLaren St (onr Mann St) MOUNT BARKER | Methodist manse; Stone walls and brick dressings; cgi roofs; timber-framed openings including timber casement windows (to front), double- hung sash windows, and doors; redbrick chimneys | Lot 190 | F9336 | CT 5831/730 | a d | 18589 |

1

| Property Address | Description and/or Extent of Listed Place | Lot No. or Part Sec | Plan No. | Certificate of Title | Section 23(4) Criteria | Heritage NR |
|---|--|---------------------------|----------|-------------------------|------------------------------|----------------|
| Monteith Ct MOUNT BARKER | Dalmeney Park – house, stables & dairy 070 171; House: walls constructed of local stone with blocks of pinkstone for dressings, hipped cgi roofs with skillion sections to sides, timber- framed openings with timber doors & timber-framed multi- paned double-hung sash windows, red-brick chimneys with coursing to top, and raked cgi veranda with timber posts. Stables including coach-house: walls constructed of local stone with red-brick dressings, hipped cgi roof, and timber-framed openings with timber doors. Barn including dairy: walls constructed of local stone with stone dressings and some timber-team lintels, cgi gable roof and timber-framed openings including timber doors. | Lot 9000 | D65901 | CT 5930/807 | a b d e f | 18598 |
| 11-13 Morphett St MOUNT BARKER | Attached Cottages; Stone walls of original row of four two-roomed cottages, cgi gable roof with skillion section to rear, red-brick chimneys, timber-framed openings with timber doors & windows. | Lot 2 | D50628 | CT 5630/734 | a b d | 18600 |
| Newenham Rd off Flaxley Rd MOUNT BARKER | Newnham; [Painted] walls constructed of local stone with red-brick dressings, hipped cgi roof, timber-framed openings with timber doors & timber- framed double-hung sash windows, red-brick chimneys, and cgi return veranda with timber posts | Lot 7 | D49619 | CT 5670/979 | ae | 18492 |
| 5 Newland St MOUNT BARKER | Cottage; [Rendered] walls constructed of local stone with red-brick dressings, hipped cgi roof with skillion section to rear [excluding later front- facing projecting hipped section to front and later veranda], timber-framed openings with timber doors & timber-framed windows including some casements to rear, and red-brick chimneys with coursing to top | Lot 143 | F9188 | CT 5666/32 | a b d | 18603 |

| Property Address | Description and/or Extent of Listed Place | Lot No. or Part Sec | Plan No. | Certificate of Title | Section 23(4) Criteria | Heritage NR |
|--|---|---------------------------|--------------------|----------------------------|------------------------------|----------------|
| 7 Newland St MOUNT BARKER | Cottage; [Rendered] walls constructed of local stone with red-brick dressings, cgi gable roof with skillion section to rear, timber-framed openings with timber doors & timber- framed multi-paned casement windows, red-brick chimneys with coursing to top, and raked cgi veranda with timber posts | Lot 153 | F9188 | CT 5779/10 | a b d | 18604 |
| 9 Newland St MOUNT BARKER | Cottage; Walls constructed of local stone with red-brick dressings, cgi gable roof with skillion section to rear, timber- framed openings with timber doors & timber-framed multi- paned casement windows, red-brick chimneys with coursing to top, and raked cgi veranda with timber posts | lot 152 | F9188 | CT 5832/447 | a b d | 18605 |
| 5-7 Pridmore Tce MOUNT BARKER | Former Ramsay Foundry; All facades, veranda, roof and walls supporting the roof. | Lot 106 lot 107 | F209775 F209775 | CT 5546/669 CT 5546/669 | acde | 16142 |
| 6 Pridmore Tce MOUNT BARKER | Former Globe Hotel slate rainwater tank; All facades, veranda, roof and walls supporting the roof. | Lot 2 | F104985 | CT 5153/497 | acd | 16143 |
| 9 Pridmore Tce , 2 Hutchinson MOUNT BARKER | The Laurels – house, cottage, gates & hedge; All facades, veranda, balcony, roof and walls supporting the roof of the main dwelling. | Lot 52 | F104985 | CT 5921/704 | adefg | 16217 |
| 10 Railway Place MOUNT BARKER | fr Presbyterian Manse; [Rendered] walls constructed of local stone with hipped cgi roof, timber-framed openings with timber doors & timber- framed windows, red-brick chimneys with coursing to top, and raked cgi return veranda with timber posts | | D15185 | CT 5805/640 | a d | 18606 |
| Springs Rd MOUNT BARKER | Clearfield Farm , house, fr farmhouse & 3 barns; All facades, roof and walls supporting the roof. | Lot 82 | F160059 | CT 5719/769 | abde | 16144 |
| Springs Rd Cnr Springs & Harper Rd MOUNT BARKER | The Buttress House; All facades, roof and walls supporting the roof. | | H150600 | CT 5396/638 | de | 16219 |

| Property Address | Description and/or Extent of Listed Place | Lot No. or Part Sec | Plan No. | Certificate of Title | Section 23(4) Criteria | Heritage NR |
|----------------------------------|--|---------------------------|----------|-------------------------|------------------------------|----------------|
| Lot 3 Springs Rd MOUNT BARKER | Greengables – house, dairy, bakehouse, barn & shed (Scarborough); House: walls constructed of local stone with stone dressings with some stone voussoirs over flat-arch openings, hipped cgi roof with various hipped and gabled additions, timber-framed openings with timber doors & timber-framed windows including early multi-paned casements and later double- hung sashes, stone chimneys with one row of coursing near top, also including kitchen and projecting chimney to rear. Attached dairy: walls constructed of local stone with red-brick dressings, cgi gable roof and timber-framed openings with timber doors & timber-framed windows. Bake- house: walls constructed of local stone with some red- brick sections, cgi gable roof, timber-framed openings with timber doors & timber-framed windows, and a projecting chimney with [rendered] stack. Barn: timber-framed with some timber-slabs and mostly cgi cladding, including tree- branch framing to additions and cgi gable roof. Shed: timber-framed openings. Tree: Several-hundred-year-old river red gum located between the pioneer house and barn. | Lot 3 | D17708 | CT 5070/639 | abdeg | 18501 |
| 12 Springs Rd MOUNT BARKER | House, fr stable, loft & residence; [Painted] walls constructed of local stone with red-brick dressings, cgi gable roof, timber-framed openings with timber doors including loft board door, & timber-framed double-hung sash windows, red-brick chimneys with coursing to top, and raked cgi veranda with timber posts. | Lot 807 | D53028 | CT 5984/821 | a b d f | 18503 |

| Property Address | Description and/or Extent of Listed Place | Lot No. or Part Sec | Plan No. | Certificate of Title | Section 23(4) Criteria | Heritage NR |
|---|---|---------------------------|-------------------|-------------------------|------------------------------|------------------|
| 21 Springs Rd MOUNT BARKER | Mount Barker Cemetery; Large public cemetery including late-19 th and 20 th - century headstones and monuments of stone and marble, also some stone surrounds, and some cast-iron and metal railings. | | HP 150600 | CT 5755/761 | acde _. | 18505 |
| 1 Stephen St MOUNT BARKER | House, fr stables of Saint Leonards; External form of the former stable and coach house structure including dormer window in the corrugated galvanised iron roof. | Lot 67 | F160244 | CT 5774/185 | e f | 18864 |
| 6 Stephen St MOUNT BARKER | House; Walls constructed of local stone with [painted] red- brick dressings, hipped cgi roofs with hipped sections to side and rear, timber-framed openings with timber doors & timber-framed double-hung sash windows, some with timber shutters, red-brick chimneys with coursing to top, and hipped concave cgi veranda with timber posts. Also stone boundary wall. | Lot 101 | F19487 | CT 5059/985 | a b d | 18508 |
| 1 Stephenson Rd MOUNT BARKER | First High School Building; All facades, veranda, roof and walls supporting the roof. | Lot 6 | D48221 | CT 5826/453 | a b c d | 16145 |
| Victoria St - Hutchison St MOUNT BARKER | Pillar Box; Victorian letterbox comprising a fluted cast-iron pillar with moulded plinth and entablature, cast-iron door and letter shute, moulded 'VR' lettering, and shallow conical cap. | Pce 108 Pce 109 | | RR RR | acde | 18509 |
| 10 Walker St MOUNT BARKER | Office, Former Coach House; All facades, roof and walls supporting the roof. | Lot 320 | F9803 | CT 5322/486 | abe | 16146 |
| 15-19 Walker St MOUNT BARKER | Retail shop, deli + café; External walls and hipped roof form of the early row cottages that have been adaptively reused as shops. | Lot 100 | D54491 | CT 5802/492 | a | 18867 |

| Property Address | Description and/or Extent of Listed Place | Lot No. or Part Sec | Plan No. | Certificate of Title | Section 23(4) Criteria | Heritage NR |
|---|--|---------------------------|----------|-------------------------|------------------------------|----------------|
| 1 Wattle St MOUNT BARKER | Patterson Reserve - Sundial & pair of trees; Triangular reserve bounded by Hurling Drive, Wellington Road and Wattle Street, and comprising a pair of mature river red gums, between which is a white marble tombstone with leaded lettering mounted onto monument comprising a sundial also including two wheels from original stripper. | Lot 92 | D10056 | CT 4030/919 | a b d e g | 18510 |
| Wellington Rd MOUNT BARKER | Former Lord Nelson Hotel; All facades, roof and walls supporting the roof. | P/S 2900 | | CT 3900/68 | abcde | 16147 |
| 1 Wellington Rd MOUNT BARKER | Original High School & War Memorial gates | PCE 108 | D48221 | CT 5826/453 | acfg | 18511 |
| 22 Wellington Rd MOUNT BARKER | House; External form, walls and detailing of the original villa. | Lot 70 | D46366 | CT 5398/928 | d | 18876 |
| 24 Wellington Rd MOUNT BARKER | House, External form, walls and detailing of the twentieth century bungalow and perimeter fencing. | Lot 50 | D43495 | CT 5312/455 | a d | 18877 |
| 26 Wellington Rd MOUNT BARKER | Netley; All facades, roof and walls supporting the roof. | Lot 1 | D7554 | CT 5608/403 | af | 16148 |
| 107 Wellington Rd MOUNT BARKER | Kingsdowne (c1860s stone); Walls constructed of raked local stone with cgi gable roof, timber-framed openings with timber doors & timber-framed windows, red-brick chimneys with coursing to top, and raked cgi return veranda with timber posts [excluding infil]. | | D23217 | CT 5426/744 | a d | 18824 |
| Springs Rd (adj 5459-818) MOUNT BARKER SPRINGS | Stone bridge nr Burnbank; Stone bridge with walls constructed of local stone, including three central pillars and side embankments [excluding later concrete and asphalt road] | | | RR | a d | 18607 |

| Property Address | Description and/or Extent of Listed Place | Lot No. or Part Sec | Plan No. | Certificate of Title | Section 23(4) Criteria | Heritage NR |
|---|--|---------------------------|------------------|----------------------------|------------------------------|----------------|
| Lot 32 Springs Rd MOUNT BARKER SPRINGS | Burnbank Farm; House: walls constructed of local stone with hipped cgi roof, timber-framed openings with timber doors & timber-framed double-hung sash windows, red-brick chimneys with coursing and some metal flue extensions to top, and concave cgi return veranda with timber posts and cast-iron brackets. Cottage: walls constructed of local stone with stone dressings and some timber lintels, cgi gable roof, timber-framed openings with timber doors & timber-framed casement windows, central stone chimney, and small cgi veranda with timber detailing. Stone barn: walls constructed of local stone with cgi gable roof, timber-framed openings and timber doors. Slab barn: timber-framed with timber-slab cladding, cgi gable roof covering original timber- shingle roof, timber-framed openings with timber doors & internal timber detailing. | Lot 32 | D18001 | CT 5083/816 | a b d e | 18506 |
| Pc 15 & 18 Springs Rd MOUNT BARKER SPRINGS | Undermount - house & barn complex; House: walls constructed of local stone with red-brick dressings, hipped cgi roof, timber-framed openings with timber doors & timber- framed double-hung sash windows, red-brick chimneys with coursing to top, and bull- nose cgi return veranda with timber posts, excluding 1990's addition. Barn: walls constructed of local stone with cgi roof and some timber detailing, excluding later hayshed and stables. | Pce 15 Pce 18 | D21465 D21465 | CT 5444/181 CT 5444/181 | a d e | 18504 |

| Property Address | Description and/or Extent of Listed Place | Lot No. or Part Sec | Plan No. | Certificate of Title | Section 23(4) Criteria | Heritage NR |
|---|---|---------------------------|----------|---|------------------------------|----------------|
| Williams Rd MOUNT BARKER SPRINGS | Farmhouse & barn, E of Williams Rd; Farmhouse: walls constructed of local stone with cgi louvre roof with side gable, timber-framed openings with timber doors & timber-framed double-hung sash windows, red-brick chimneys with coursing and metal flue extensions to top, and bull-nose verandas with timber posts. Barn with loft: walls constructed of local stone with cgi gable roof with gable section to side at rear, timber-framed openings with timber doors & timber-framed windows. | Lot 11 | D26610 | CT 5082/610 | a d | 18825 |
| Cattle Route Rd cnr Mount Summit Rd MOUNT BARKER SUMMIT | fr Kavanagh Farm - dairy & barn; Dairy: walls constructed of local stone with cgi gable roof with skillion section to rear [excluding zincalume tile- profile cladding], and timber- framed openings with timber doors & timber-framed windows. Barn: walls constructed of local stone with cgi gable roof with skillion section to rear, and timber- framed openings with timber doors & timber-framed windows. | Lot 531 | D58318 | CT 5868/15 | adf | 18552 |
| Mount Summit Rd MOUNT BARKER SUMMIT | Mount Barker Summit Conservation Reserve; Mountain and surviving indigenous flora and flora | | | CR 5382/806 CR 5760/494 CR 5761/341 | acdefg | 18601 |

| Property Address | Description and/or Extent of Listed Place | Lot No. or Part Sec | Plan No. | Certificate of Title | Section 23(4) Criteria | Heritage NR |
|---|---|---------------------------|----------|-------------------------|------------------------------|----------------|
| Mount Summit Rd MOUNT BARKER SUMMIT | | | D33997 | CT 5076/405 | a b d | 18602 |
| Springs Rd MOUNT BARKER SUMMIT | Lester farm - house & diary; House: walls constructed of local stone with [painted] red- brick dressings, hipped roof [excluding later tile cladding] with skillion section to rear, timber-framed openings with timber doors & timber-framed double-hung sash windows, red-brick chimneys with coursing to top and metal flue extensions, and cgi bull-nose return veranda with iron detailing. Dairy: walls constructed of local stone with red-brick dressings, cgi skillion roof and timber-framed openings. | Lot 83 | F160060 | CT 5782/908 | a d | 18507 |
| Lot 11 Springs Rd MOUNT BARKER SUMMIT | Quambi - ruined house, tank, walls, cork & olive trees; Ruined house: walls constructed of local stone with any surviving timber detailing. Tank: Stone underground tank. Walls: walls constructed of local stone. Trees: original olive and cork trees in historic orchards. | Lot 11 | D17131 | CT 5766/733 | a d e g | 18502 |

Description and/or Extent of Lot No. Listed Place or Part Certificate of Section Title 23(4) Heritage Property Address Plan No. NR Sec Criteria House "Warrakilla", fr D28690 CT 5868/541 18300 Aldgate-Lot 5 adef Strathalbyn Rd Wheatsheaf Inn; Original 1842 MYLOR hotel constructed of tuckpointed river pebbles with hipped cgi roof and timberframed openings. 1882 mansion is constructed using sandstone (façade), coursed bluestone (rear) with rendered red-brick dressing with Italianate detailing, red-brick chimneys, timber-framed openings, timber doors and timber-framed double-hung sash windows Uniting Church, fr Primitive Methodist; all facades, roof CT 5456/336 16149 1-3 Allargue St Lot 175 D62 acd NAIRNE and walls supporting the roof 20 Allargue St House, fr Schoolmasters D58824 CT 5867/818 18826 Lot 10 a d NAIRNE Residence; Walls constructed of coursed local stone with red-brick dressings including a projecting string course above veranda, hipped cgi roof, timber-framed openings with timber doors & timber-framed double-hung sash windows, red-brick chimneys with coursing to top, and hipped concave cgi veranda with timber posts and brackets 2 Summit Road Loft-house; (Painted) walls Lot 2 D1784 CT 5642/418 abd 18827 NAIRNE constructed of local stone with cgi gable roof with skillion section to rear, timber-framed openings with timber doors & timber-framed windows including loft window, red brick chimneys with coursing to top 8 Burns St Cottage & outbuilding: Walls F5861 CT 5131/328 18828 Lot 9 ad NAIRNE constructed of local stone [partly rendered] with red-brick dressings, hipped cgi gable roof with skillion section to rear, timber-framed openings with timber doors & timberframed double-hung sash windows, red-brick chimneys with coursing to top, and bullnose cgi veranda with timber posts. Also stone outbuilding to rear with cgi roof and timber-framed openings.

| Property Address | Description and/or Extent of Listed Place | Lot No. or Part Sec | Plan No. | Certificate of Title | Section 23(4) Criteria | Heritage NR |
|------------------------------|--|---------------------------|----------|-------------------------|------------------------------|--------------------|
| 3 Commercial St NAIRNE | Cottage, fr Shakes Cottage; Walls constructed of local stone with remnant thatched gable roof with cgi covering, and timber-framed openings with timber doors & timber- framed windows. | | D33910 | CT 5081/77 | abde | 18829 |
| 5 Daniel Court NAIRNE | Clezy's Barn & Stables; All facades, roof and walls supporting the roof. | Lot 185 | D50012 | CT 5558/23 | a b d e | <mark>16150</mark> |
| 6 Daniel Court NAIRNE | Clezy's Farm House; All facades, roof and walls supporting the roof. | Lot 168 | D50012 | CT 5558/10 | abde | 16151 |
| 2/4 DeGacher St NAIRNE | Former Railway Station Group, attached cottages, shed & water tank; All facades, veranda, roof and walls supporting the roof. | Lot 95 | D212159 | CT 5696/467 | acdef | 16221 |
| 6 De Gacher St NAIRNE | Byethorne Cottage & outbuilding; All facades, veranda, roof and walls supporting the roof. | Lot 65 | F157400 | CT 5718/991 | a b | <mark>16152</mark> |
| 13 De Gacher St NAIRNE | Cottage (stone, mid C19); Walls constructed of local stone with red-brick dressings, hipped cgi gable roof, timber- framed openings with timber doors & timber-framed double- hung sash windows, red-brick chimneys with coursing to top, and bull-nose cgi return veranda with timber posts. | Lot 4 | D16540 | CT 5679/250 | a d | 18830 |
| 3 Edinborough St NAIRNE | Cottage & outbuilding, fr Methodist Sunday School; Buildings with hipped cgi roofs, timber-framed openings with timber doors & timber- framed windows, later brick chimney with coursing to top, and later continuous raked cgi veranda with timber posts | Lot 50 | F157385 | CT 5558/610 | ac | 18831 |
| 15 Edinborough St NAIRNE | Barn: walls constructed of local stone with cgi gable roof, and timber-framed openings with timber doors. | Lot 841 | DP50950 | CT 6106/345 | a b d f | 18833 |
| 15A Edinborough St NAIRNE | House (rendered) & barn (stone), fr Methodist manse; House: walls constructed of [rendered] local stone with gable roof [excluding later cladding], timber-framed openings with timber doors & timber-framed windows, and [rendered] chimneys with some coursing. | Lot 482 | DP50950 | CT 6106/346 | a b d f | |

| Property Address | Description and/or Extent of Listed Place | Lot No. or Part Sec | Plan No. | Certificate of Title | Section 23(4) Criteria | Heritage NR |
|-----------------------------|--|---------------------------|----------|-------------------------|------------------------------|----------------|
| 19 Edinborough st NAIRNE | Cottage, stone; The external form and materials of the early cottage. Excludes contemporary additions to the rear. | Lot 761 | D82959 | CT 6056/192 | a d | 18889 |
| 21 Edinborough St NAIRNE | Cottage (stone); Walls constructed of coursed local stone with parapet gables, gable roof with skillion section to rear, timber-framed openings with timber doors & timber-framed casement windows, and red-brick chimneys with coursing to top. | Lot 763 | DP82959 | CT 6056/195 | a d | 18834 |
| 7 Elizabeth St NAIRNE | Sims House; Walls constructed of coursed local stone with red-brick dressings, hipped cgi roof, timber-framed openings with timber doors & timber-framed double-hung sash windows, red-brick chimneys with coursing to top, and bull-nose cgi veranda with timber posts and cast-iron lace brackets. | Lot 20 | DP89186 | CT 66098/730 | a d | 18835 |
| Jeffrey St NAIRNE | Barn-house; Walls constructed of local stone with red-brick cambered arches over openings and some timber framing and cgi cladding, cgi gable roof with skillion section to rear, timber- framed openings with timber doors & timber-framed windows, and red-brick chimney. | Lot 17 | D12666 | CT 5076/429 | abdef | 18675 |
| 3 Jeffrey St NAIRNE | House, fr Wesleyan Chapel; All facades, roof and walls supporting the roof. | Lot 181 | D62 | CT 5200/380 | abcd | 16153 |
| 7 Junction St NAIRNE | Pioneer Cottage; [Rendered] walls constructed of local stone with hipped cgi roof with later front-facing gabled section to side and skillion section to rear, timber-framed openings with timber doors & timber-framed windows, and [painted] red-brick chimneys with coursing to top | Lot 57 | D62 | CT 5224/417 | a b d e | 18617 |

| rable | WILB/8- | Local | Heritage | Places |
|-------|---------|-------|----------|--------|
| | | | | |

| Property Address | Description and/or Extent of Listed Place | Lot No. or Part Sec | Plan No. | Certificate of Title | Section 23(4) Criteria | Heritage NR |
|----------------------------|---|---------------------------|----------|-------------------------|------------------------------|----------------|
| Little Dublin Rd NAIRNE | House (mid C19, Ryder Kain); House: walls constructed of mud and local stone with hipped cgi roof over original timer-shingles, stone chimney with coursing to top. Excluding window joinery, veranda and outbuildings and other structures. | Lot 5 | D13875 | CT 5560/320 | abde | 18611 |
| Little Dublin Rd NAIRNE | Tarandi House (C19, Ryder Kain) 093 191; Walls constructed of local stone with red-brick dressings, hipped cgi roofs, timber-framed openings with timber doors & timber- framed double-hung sash windows, [painted] red-brick chimneys with moulded coursing to top, and bull-nose cgi return veranda with timber posts. | Lot 2 | D13875 | CT 5066/150 | a d f | 18610 |
| 75 Main Rd NAIRNE | Shop & resident, fr bakery; Walls constructed of local stone with timber lintels, cgi gable roof, and timber-framed openings | Lot 48 | D62 | CT 5278/650 | acde | 16233 |
| 2-4 McNicol Lane NAIRNE | Cottage; Walls constructed of local stone with [projecting rendered] dressings, hipped cgi roof, timber-framed openings with timber doors & timber-framed windows, red- brick chimney with coursing to top, and later bull-nose cgi veranda with timber posts. | Lot 230 | D17788 | CT 5725/666 | a d | 18612 |
| 3 Nixon St NAIRNE | Cemetery & tree; Cemetery: large cemetery block with variety of gravestones including marble, stone and granite, with some stone, brick and concrete surrounds, and some cast-iron or metal railings. Tree: Mature eucalypt adjacent Farquarson Road side of cemetery. | Lot 230 | DP62 | CT 5735/860 | aceg | 18614 |
| 12 North Rd NAIRNE | Cottage; Walls constructed of coursed local stone with [rendered] red-brick dressings, hipped cgi roof with skillion section to rear, timber-framed openings with timber doors & timber-framed double-hung sash windows, red-brick chimneys with coursing to top, and hipped concave cgi veranda with timber posts. | Lot 97 | F157432 | CT 5543/728 | a d | 18615 |

| Property Address | Description and/or Extent of Listed Place | Lot No. or Part Sec | Plan No. | Certificate of Title | Section 23(4) Criteria | Heritage NR |
|--|--|---------------------------|----------|-------------------------|------------------------------|----------------|
| 24 North Rd NAIRNE | Cottage; All facades, veranda, roof and walls supporting the roof. | Lot 99 | F157434 | CT 5545/354 | a d | 16154 |
| 47 North Road NAIRNE | Stoddart's House; All facades, roof and walls supporting the roof. | Lot 100 | D25822 | CT 5431/313 | abc | 16155 |
| 67 North Rd NAIRNE | Cottage; All facades, roof and walls supporting the roof. | Lot 11 | D62 | CT 5069/458 | a d | 17245 |
| 39-41 Princes Hwy NAIRNE | Detached Shop; All facades, roof and walls supporting the roof. | Lot 26 | D43551 | CT 5298/230 | ad | 16225 |
| 50 Princes Hwy NAIRNE | Soldiers Memorial Hall, & outbuilding; All facades, roof and walls supporting the roof. | Lot 620 | D76898 | CT6008/894 | ac | 16226 |
| 54 Princes Hwy NAIRNE | St Joseph's Catholic Church, fr school (1875-1956); All facades, roof and walls supporting the roof. | Lot 74 | F157409 | CT 5358/176 | acde | 16227 |
| 56 Princes Hwy , cnr Leith St NAIRNE | House; [Rendered] walls constructed of local stone with hipped cgi roof with hipped section to rear, timber-framed openings with timber doors & timber-framed windows, red- brick chimneys with coursing to top [excluding later front veranda]. | | F157392 | CT 5431/871 | a d | 18620 |
| 57-59 Princes Hwy NAIRNE | Shop, Stable Block; Walls constructed of coursed local stone with stone block dressings and substantial timber lintels, cgi gable roof, and timber-framed openings with timber doors & timber- framed windows | Lot 101 | D24002 | CT 5123/210 | abcdef | 18621 |
| 60 Princes Hwy NAIRNE | Millers Arms Hotel & outbuildings; All facades, veranda, balcony, roof and walls supporting the roof. | Lot 103 | D49303 | CT 5554/378 | abcde | 16228 |
| 62 Princes Hwy NAIRNE | Crooked Billett Hotel; All facades, veranda, roof and walls supporting the roof. | Lot 104 | D49303 | CT 5554/577 | abd | 18622 |
| 70-72 Princes Hwy NAIRNE | Shop Pair of stone shops; All facades, veranda, roof and walls supporting the roof. | Lot 119 | DP27 | CT 5943/616 | abd | 16232 |
| 77 Princes Hwy NAIRNE | Stables to rear District Hotel; Walls constructed of local stone with timber lintels, cgi gable roof, and timber-framed openings | Lot 49 | D62 | CT 5133/59 | a b d | 18613 |

| Property Address | Description and/or Extent of Listed Place | Lot No. or Part Sec | Plan No. | Certificate of Title | Section 23(4) Criteria | Heritage NR |
|-----------------------------|--|---------------------------|--------------------|----------------------------|------------------------------|----------------|
| 78-80 Princes Hwy NAIRNE | Shop/Office; All facades, veranda, roof and walls supporting the roof. | Lot 2 Lot 3 | F139752 F139753 | CT 5258/15 CT 5258/15 | acdef | 16234 |
| 79 Princes Hwy NAIRNE | Cottage; Walls constructed of local stone with [painted] red- brick dressings, hipped cgi roof, timber-framed openings with timber doors & timber- framed double-hung sash windows, red-brick chimneys with coursing to top, cellar openings and central steps | Lot 43 | F157378 | CT 5355/801 | a d | 18624 |
| 81 Princes Hwy NAIRNE | Former Blacksmiths Shop & Undertakers; All facades, roof and walls supporting the roof. | Lot 1 | F142767 | CT 5261/242 | acde | 16236 |
| 82 Princes Hwy NAIRNE | Nairne Institute; All facades, roof and walls supporting the roof. | Lot 34 Lot 35 | F157369 F157369 | CT 5796/919 CT 5796/919 | acd | 16237 |
| 83-85 Princes Hwy NAIRNE | Shop, fr Jackson butcher shop, cellar & outbuilding; All facades, roof and walls supporting the roof. | Lot 1 | F11804 | CT 5090/556 | a d e | 16239 |
| 84 Princes Hwy NAIRNE | Market Square; The whole of the Old Market Square Village Green including landscape features and plaques. | PCE 91 PCE 92 | F216711 F216711 | CT 6035/171 | acf | 21949 |
| 87 Princes Hwy NAIRNE | Former Butchers Stables; All facades, roof and walls supporting the roof. | Lot 2 | F11804 | CT 5455/195 | ade | 16240 |
| 88 Princes Hwy NAIRNE | Fire Station; Walls constructed of red-brick with parapets and metal framed doors with fixed multi-paned windows | Lot 53 | F157388 | CT 5723/445 | ade | 18625 |
| 90-92 Princes Hwy NAIRNE | Post Office; All facades, veranda, roof and walls supporting the roof. | Lot 108 | D62 | CT 5625/136 | a d | 16241 |
| 93 Princes Hwy NAIRNE | Bayfield Cottage; All facades, roof and walls supporting the roof. | Lot 62 | D62 | CT 5454/394 | acdf | 16242 |
| 94 Princes Hwy NAIRNE | Former Police Station; All facades, veranda, roof and walls supporting the roof. | | H170600 | CR 5452/508 | a d | 16243 |
| 96 Princes Hwy NAIRNE | Chapman's Cottage; Brick or stone buildings dating from before 1960, including brickwork, any surviving stonework, cgi roofs, and timber or metal-framed openings. | Lot 54 | F157389 | CT 5286/278 | adef | 16244 |

| Property Address | Description and/or Extent of Listed Place | Lot No. or Part Sec | Plan No. | Certificate of Title | Section 23(4) Criteria | Heritage NR |
|---------------------------|---|----------------------------|-------------------|---|------------------------------|----------------|
| 97 Princes Hwy NAIRNE | Cottage; House: walls constructed of coursed blocks of stone with red-brick dressings and detailing, louvred and gabled cgi roof, timber-framed openings with timber doors & timber-framed windows [excluding boardings], and red-brick chimneys. Barn: timber- framed barn with timber and cgi cladding, timber detailing, cgi gable roof with projecting gabled louvre along ridge, and timber-framed openings. | Lot 100 | F42319 | CT 5842/595 | a d e | 16245 |
| 100 Princes Hwy NAIRNE | Shop, fr Bootshop, Hospital Outbuilding (fr Beehive Inn); All facades, veranda, roof and walls supporting the roof. | Lot 55 | F157390 | CT 5780/378 | a d | 16246 |
| 103 Princes Hwy NAIRNE | Timmins Cottage & Outbuildings; All facades roof, and walls supporting the roof. | Lot 76 | D62 | CT 5453/948 | acde | 16247 |
| 104 Princes Hwy NAIRNE | Dove Cottage; Walls constructed of local stone with later modifications to double gable roof, timber-framed openings with timber-framed multi-paned windows, stone brick chimneys one with coursing to top, and later raked cgi veranda with timber posts. | Lot 105 | D62 | CT 5139/885 | a d e | 18672 |
| 109 Princes Hwy NAIRNE | Bigmore Cottage; All facades, roof and walls supporting the roof. | Lot 6 | D20987 | CT 5777/293 | a d | 16248 |
| 118 Princes Hwy NAIRNE | Pair of Cottages; All facades, veranda, roof and walls supporting the roof. | Lot 94 | D62 | CT 5416/470 | abd | 16249 |
| 120 Princes Hwy NAIRNE | House (Haine); External form and materials of the early villa. Excludes rear addition. | Lot 93 | D62 | CT 5445/170 | a d | 18901 |
| 121 Princes Hwy NAIRNE | Chapman's Factory; Substantial exterior brick wall along Princes Highway/Main Street and Bridge Street frontages, constructed of red brick with corbelling, excludes tall section on Bridge Street. | Lot 85 Lot 86 Lot 87 | D62 D62 D62 | CT 5677/429 CT 5677/429 CT 5677/429 | a d | 18673 |

| Property Address | Description and/or Extent of Listed Place | Lot No. or Part Sec | Plan No. | Certificate of Title | Section 23(4) Criteria | Heritage NR |
|------------------------|---|---------------------------|----------|-------------------------|------------------------------|----------------|
| 35 South Tce NAIRNE | Uurailia; two storey house with walls constructed of squared local stone with brick dressings and detailing including coursing, some random stone walls, hipped cgi roof with front-facing gable, timber-framed openings with timber doors & timber- framed double-hung sash windows, red-brick chimneys with coursing to top, and raked cgi veranda and balcony with timber posts, railings and cast-iron detailing. | Lot 32 | D62 | CT 5134/994 | a b d | 18676 |
| 2 Thomas St NAIRNE | Former Tannery; All facades, roof and walls supporting the roof. | Lot 43 | D67242 | CT 5943/523 | acd | 16156 |
| Woodside Rd NAIRNE | Benella - house, barns & fr mill (082 242); House: walls constructed of local stone with [rendered] dressings, hipped cgi roof, timber-framed openings with timber doors & timber-framed double-hung sash windows, [painted] red- brick chimneys with coursing to top, and concave cgi return veranda with timber posts. fr mill: two storey building with walls constructed of local stone with red-brick dressings, cgi gable roof, timber-framed openings with timber doors & timber-framed windows, and projecting windlass over loft door at gable end. Barns: walls constructed of local stone with cgi gable roofs and timber-framed openings. Also timber-framed barn with some timber-slab and some cgi cladding | 92 | D64153 | CT 5921/432 | acdf | 18680 |
| Woodside Rd NAIRNE | fr grain-store (Mills); Walls constructed of local stone with some sections of Watts' bricks, cgi gable roof and timber-framed openings | Lot 50 | D54854 | CT 5806/901 | ae | 18678 |
| Woodside Rd, NAIRNE | Former Railway Dam. | Lot 2001 | D71386 | CT 5973/455 | af | 18906 |

| Property Address | Description and/or Extent of Listed Place | Lot No. or Part Sec | Plan No. | Certificate of Title | Section 23(4) Criteria | Heritage NR |
|---------------------------------------|--|---------------------------|------------------|----------------------------|------------------------------|----------------|
| Woodside Rd , Hay Valley NAIRNE | fr hay Valley chapel & cemetery; Walls constructed of coursed blocks of local stone with stone-block dressings and projecting date- stone above porch, cgi gable roof with central gabled porch to front, and timber-framed lancet windows. Also cemetery with surviving 19th- century gravestones and surrounds | 77 | F157512 | CT 5544/385 | a b d e | 18679 |
| Darby Rd PAECHTOWN | Glenmona, 3 level house, cottage & barn (aka Glendarra); Three-level loft- house with stone cellar, [rendered] walls, half-hipped cgi roof, timber-framed openings with timber doors & timber-framed casement windows including loft window, red-brick chimneys with coursing to top, and raked cgi veranda with timber posts. Later two storey cottage: walls constructed of local stone with red-brick dressings, cgi gable roof, timber-framed openings with timber doors & timber- framed windows, and red- brick chimneys. Barn: pegged and braced timber barn with timber-slab drop-slot infill, including timber-framed cgi- clad addition with internal slab partition and loft floor. Timber frames are split and adzed, with slabs being pit sawn | Pc 3 Pc 4 | F40265 F40265 | CT 5289/704 CT 5289/704 | a d | 18687 |
| Shady Grove Rd PARIS CREEK | Farmhouse (Aystevale); Walls constructed of coursed local stone with projecting stone chimney, cgi gable roof, timber-framed openings with timber doors & timber-framed casement windows, and a later continuous raked cgi veranda with timber posts | | H150500 | CT 5437/468 | ae | 18685 |
| Morris Rd PROSPECT HILL | Community Post Office; Walls constructed of local stone with red-brick dressings and parapet, cgi roof, timber- framed openings with timber doors & timber-framed windows, and raked cgi veranda with timber posts | Lot 52 | D50579 | CT 5633/451 | a b d e | 18690 |

| Property Address | Description and/or Extent of Listed Place | Lot No. or Part Sec | Plan No. | Certificate of Title | Section 23(4) Criteria | Heritage NR |
|-----------------------------------|--|---------------------------|----------|-------------------------|------------------------------|----------------|
| Morris Rd PROSPECT HILL | Cottage, fr James Cottage; Walls constructed of wattle & daub with sapling frame (partially rendered), projecting chimneys, cgi roof hipped at one end and gabled at the other with skillion section to rear, timbeframed openings with timber doors & timber- framed windows. | Lot 976 | F5423 | CT 5496/748 | ac | 18691 |
| Morris Rd PROSPECT HILL | Prospect Hill Uniting Church, fr Wesleyan, barn & Memorial; Church: walls constructed of coursed local stone with stone surrounds including shaped stone voussoirs over lancets, cgi gable roof with hipped section to rear and gabled porch to front, and timber- framed openings with timber doors & timber-framed lancet windows, also half-round topped window to porch. Barn: timber-framed barn with upright timber-slab cladding and some cgi walling, and a hipped cgi roof. Memorial: stone obelisk with plinth and inscriptions. | Lot 978 | F5423 | CT 5832/451 | abd | 18692 |
| Lot 52 Morris Rd PROSPECT HILL | House; Walls constructed of local stone with red-brick dressings, hipped cgi roof, timber-framed openings with timber doors & timber-framed double-hung sash windows, red-brick chimneys with coursing to top, and bull-nose cgi return veranda with timber posts | Lot 52 | D50579 | CT 5633/451 | a b d | 18686 |

Mount Barker District Council Table Section Table MtB/8- Local Heritage Places

| Property Address | Description and/or Extent of Listed Place | Lot No. or Part Sec | Plan No. | Certificate of Title | Section 23(4) Criteria | Heritage NR |
|----------------------------------|---|---------------------------|----------|-------------------------|------------------------------|----------------|
| Back Callington Rd SAINT IVES | Allambie - two houses, cottage, barn & stone outbuildings; Original cottage: Walls constructed of [painted] local stone with cgi gable roof, timber-framed openings with timber doors & timber-framed casement windows & red-brick chimneys. Later house, Walls constructed of local stone with red-brick dressings, hipped cgi roof, timber-framed openings with timber doors & timber- framed windows, red-brick chimneys, and cgi veranda with timber posts. Shearing shed, Two-level building constructed of local stone and mud with parapet gables, cgi gable roof, timber-framed openings with timber doors & timber-framed windows. Shearers' quarters, walls constructed of local stone with red-brick dressings and parapet gable, cgi gable roof, timber-framed openings with timber doors & timber-framed casement windows, & red- brick chimney. Cellars have stone walls, cgi gable roofs and timber-framed openings. Other buildings have stone walls | Lot 21 | D33816 | CT 5479/352 | acdf | 18693 |
| Fidler Lane WISTOW | Cottage; Walls constructed of local stone with hipped cgi roof, and timber-framed openings with timber doors & timber-framed windows. | Lot 23 | D42365 | CT 5290/862 | a b | 18697 |
| Fidler Lane WISTOW | Cottage; Walls constructed of coursed local stone with hipped cgi roof with skillion section to rear, timber-framed openings with timber doors & timber-framed windows, [painted] red-brick chimneys with coursing to top, and bull- nose cgi veranda with timber posts. | Lot 21 | D42365 | CT 5290/860 | ad | 18696 |
| Hender Rd WISTOW | Yunkunga; All facades, roof and walls supporting the roof. | Lot 91 | F208132 | CT 5477/666 | a d | 16211 |

| Property Address | Description and/or Extent of Listed Place | Lot No. or Part Sec | Plan No. | Certificate of Title | Section 23(4) Criteria | Heritage NR |
|---------------------------|--|---------------------------|----------|-------------------------|------------------------------|----------------|
| Longvalley Rd WISTOW | House (c1870's stone); Walls constructed of large blocks of coursed local stone with red- brick dressings, hipped cgi louvre roof, timber-framed openings with timber doors & timber-framed double-hung sash windows, [painted] red- brick chimneys with coursing to top, and a bull-nose cgi return veranda with turned timber posts. | Lot 7 | F1849 | CT 5526/924 | a b d | 18698 |
| Morning Star Rd WISTOW | Cottage, former Police Station; Walls constructed of coursed blocks of local stone with larger stone quoins and timber lintels over openings, a cgi gable roof with timber barge-boards, and timber- framed multi-paned windows | Lot 4 | D46836 | CT 5462/409 | a d | 18699 |
| Morning Star Rd WISTOW | fr Morning Star Hotel & stone walls; Walls constructed of local stone with some red- brick dressings, hipped cgi roof with some gables and a louvre section to rear, timber- framed openings with timber doors & timber-framed double- hung sash windows, red-brick chimneys with coursing to top, and bull-nose cgi return veranda with timber posts | Lot 4 | D46836 | CT 5462/409 | abcde | 18700 |
| Wellington Rd WISTOW | Greenbank Monument (Sundial); Four-sided round- topped monument with plaques to front and a sundial to top, also including wheel from original stripper. | | | RR | a c d | 18701 |
| Wellington Rd WISTOW | Cottage, (Stokes); [Rendered] walls, cgi gable roof, timber- framed openings with timber doors & high timber-framed windows, and a raked cgi veranda with timber posts and later timber detailing and railings. | 151 | F218468 | CT 5854/60 | асе | 18702 |

| Property Address | Description and/or Extent of Listed Place | Lot No. or Part Sec | Plan No. | Certificate of Title | Section 23(4) Criteria | Heritage NR |
|--------------------------------|--|--------------------------------------|--|--|------------------------------|----------------|
| Lot 23 Wellington Rd WISTOW | Seventh Day Adventist Church, fr Primitive Methodist; Walls constructed of local stone with stone plinth and buttresses, projecting sills and lancet surrounds, cgi gable roof with gabled section to rear and timber barge-boards, timber-framed openings with timber doors & timber-framed lancet windows, and rendered belfry over front gable | Lot 23 | F32751 | CT 5102/227 | a b d | 18703 |
| Wellington-Paech Rd WISTOW | Stone Barns, fr Eden Park; Pair of barn with walls constructed of local stone, cgi gable roofs, and timber- framed openings with timber doors & timber-framed windows | Lot 50 | D52180 | CT 5786/424 | acde | 18705 |
| Yunkunga Rd WISTOW | Eden Park - outbuilding, school & residence; School: walls constructed of coursed blocks of local stone with [painted] red-brick dressings, hipped cgi roof, timber-framed openings with timber doors & timber-framed double-hung sash windows, iron chimney flues with caps, and later timber-framed porch with weatherboard cladding. School residence: walls constructed of coursed blocks of local stone with [painted] red-brick dressings, hipped louvre cgi roof with skillion section to rear, timber-framed openings with timber doors & timber-framed double-hung sash windows, red-brick chimneys with coursing to top, and raked cgi veranda with timber posts and detailing. Outbuilding: walls constructed of local stone with red-brick dressings, hipped cgi roof, and timber-framed openings with timber doors & timber- framed double-hung sash windows. | Lot 91 Lot 92 Pce 93 Pce 94 | D216306 D216306 D216306 D216306 | CT 5907/338 CT 5907/338 CT 5907/338 CT 5907/338 | a b d | 18704 |
| 1 Woodside Rd , Hay Valley | Stone pumpshaft in railway dam; Pumpshaft constructed of concrete and local stone, partially submerged within dam | Lot 3 | F107663 | CT 5187/704 | abcde | 18677 |

Local Heritage Development Plan Amendment

Mount Barker District Council

Attachment C

Attachment C

Replacement map – Heritage Overlay Map MtB/7



MOUNT BARKER

Overlay Map MtB/7 HERITAGE

State heritage place
 Local heritage place
 Historic Conservation Area
 Contributory item

MOUNT BARKER COUNCIL Consolidated - 20 August 2020

Local Heritage Development Plan Amendment

Mount Barker District Council

Attachment D

Attachment D

Replacement map – Heritage Overlay Map MtB/9



For further information on State and Local Heritage Places and Contributory Items please refer to the relevant tables within this document.

Historic Conservation Area 3 Druids Avenue, Mount Barker Area

MOUNT BARKER

500 m

Overlay Map MtB/9 HERITAGE

0

State heritage place Local heritage place Historic Conservation Area Contributory item

MOUNT BARKER COUNCIL Consolidated - 20 August 2020

Attachment E



Heritage points are indicative only. For further information on State and Local Heritage Places and Contributory Items please refer to the relevant tables within this document.

Historic Conservation Area

- Druids Avenue, Mount Barker Area Exhibition Road, Mount Barker Area 3 5
- Gawler Street Area
- Hack Mill Streets, Mount Barker Area Paddys Hill, Mount Barker Area
- 6 7 13 19 Kia-Ora Street, Mount Barker Area
 - State heritage place
 - Local heritage place

Historic Conservation Area Contributory item

MOUNT BARKER

0 m 0

5

Overlay Map MtB/10 HERITAGE

0

MOUNT BARKER COUNCIL Consolidated - 20 August 2020

Attachment F



5 Exhibition Road, Mount Barker Area

MOUNT BARKER

Overlay Map MtB/13 HERITAGE

Local heritage place
 Historic Conservation Area
 Contributory item

MOUNT BARKER COUNCIL Consolidated - 20 August 2020

Attachment G



MOUNT BARKER COUNCIL Consolidated - 20 August 2020

Contributory item

Attachment H



Overlay Map MtB/18 HERITAGE

State heritage place
 Local heritage place
 Historic Conservation Area
 Contributory item

MOUNT BARKER COUNCIL Consolidated - 20 August 2020 .

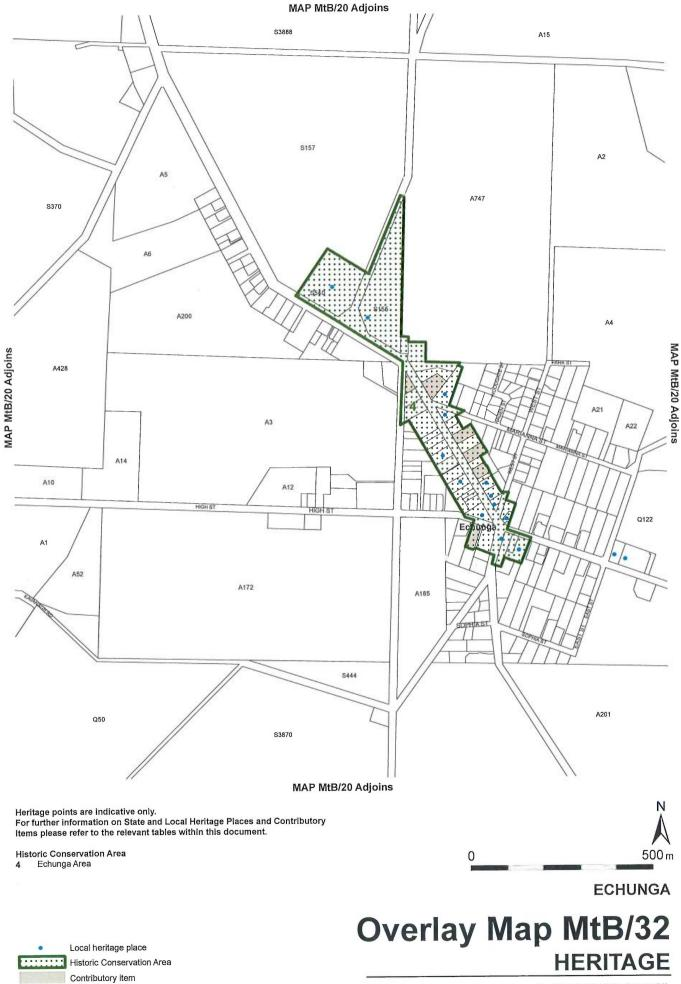
Attachment I



MOUNT BARKER COUNCIL Consolidated - 20 August 2020

Contributory item
Development Plan Boundary

Attachment J

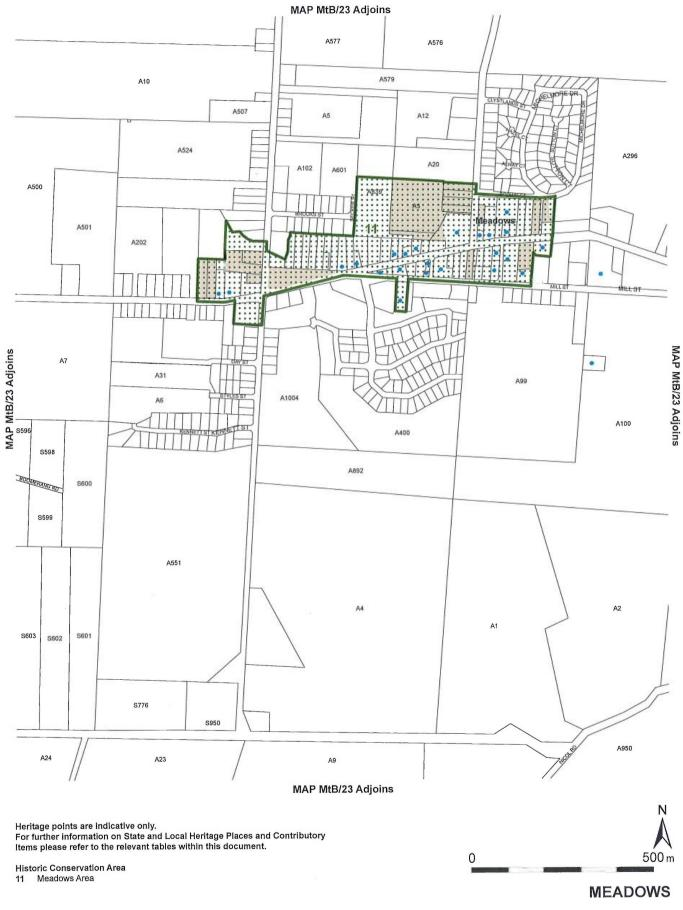


Development Plan Boundary

Consolidated - 20 August 2020

Attachment K

4



Overlay Map MtB/34 HERITAGE

Contributory item
Development Plan Boundary

Local heritage place

Historic Conservation Area

Consolidated - 20 August 2020


Attachment L



State heritage place
 Local heritage place
 Historic Conservation Area
 Contributory item

MOUNT BARKER COUNCIL Consolidated - 20 August 2020

HERITAGE







Heritage Sub-Committee Panel

Minutes

| Tuesday 7 September 2021: 9.00 - 2.30pm |
|---|
| Mount Barker District Council |

| PANEL: | Allan Holmes (Chair), Bruce Harry, Michael Queale |
|--------------|--|
| APOLOGIES: | Nil |
| AGD STAFF: | Nadia Gencarelli Catherine Hollingsworth Reena Gupta |
| MOUNT BARKER | |

DISTRICT COUNCIL: Gler

Glenn Searle, Pippa Buckberry (heritage consultant)

| Item No. | Details |
|----------|---|
| 1.1 | Welcome & Apologies |
| | The Chair welcomed all to the Panel meeting for the Mount Barker District Council Local Heritage in Transition Development Plan Amendment. |

2.0 Overview of Meeting - Role of the Panel

Panel members confirmed the role of the Panel, which is to review those properties proposed for Local Heritage listing for which an objection had been received. The review will consider whether each of the properties satisfy the Local Heritage criteria (the criteria) as set out in section 67(1) of the *PDI Act* (and former *Development Act 1993*). It was noted that no request to be heard by the Panel had been made by any of the objectors.

All the places proposed for Local Heritage listing by Council comprised former contributory items, located within the Heritage Conservation Areas of the former Mount Barker Development Plan. The subject properties have transitioned as Representative Buildings and are located within the Historic Area Overlay of the Planning and Design Code (the Code). As such they are afforded a level of additional protection through the Overlay provisions.

Panel members acknowledged that in response to initial recommendations by the Panel on the Statement of Intent, Council had completed further work and provided greater detail within the survey data sheets.

3.0 Items for Consideration

3.1 Council Attendance

Glenn Searle and Pippa Buckberry (heritage consultant) were in attendance for the Mount Barker District Council.

Pippa gave an overview of her role and it was acknowledged that she was not the author of the Heritage Review, but had been retained for various aspects of the research. She noted the context within which the survey and DPA had been commenced, when initially existing contributory items would not be carried over into the Code. The limited time in which to complete the review of contributory items was also acknowledged.

With respect to individual listings, Pippa noted that some architectural styles became fashionable 'firsts' in

#17637729





Government of South Australia Department of Planning, Transport and Infrastructure regional areas at a date later than the metropolitan area. Council noted that the dwellings at 96 Princes Highway, Littlehampton and 38 Venables Road, Macclesfield were considered substantial and significant within the context of the individual townships, with the townships themselves displaying unique themes with respect to prosperity and development in the broader Mount Barker area. 38 Venables Road was also considered the strongest dwelling for elevation due to its association with the brewery and its prominence in the street of Macclesfield. Both the brewery and butter factory were of importance to the local area and had originally been part of a single site with the subject dwelling.

3.2 Objector Items

| Name | Council Action | Discussion | Panel Recommendation |
|-------------------------------------|-------------------------------|---|--|
| 96 Princes Highway (a) (d) | Recommended for listing | A nice example of an eclectic bungalow, however, significance to the local area and justification for listing is not established. | Does not satisfy (a) or (d) Not supported for listing |
| 23 Cameron Road (a) (d) | Recommended for listing | Displays design attributes above the ordinary noting construction in the local Macclesfield sandstone, ornamental chimneys and raised verandah with bluestone. Together with the adjacent properties is representative of the period of development. | Satisfies (a) and (d) Recommended for Local Heritage listing |
| 65 – 67 Gawler Street (a) (b) | Removed from proposed listing | The building displays low integrity as it is heavily altered from original and the associated stockyards no longer exist. | Does not satisfy (a) or (b) Not supported for listing (Not considered to meet threshold for Representative Building) |
| 15 – 19 Walker Street (a) | Removed from proposed listing | Displays low integrity with significant alteration to the original buildings. | Does not satisfy (a) Not supported for listing |
| 11 Exhibition Road (a) (d) | Removed from proposed listing | Does not display sufficient significance to meet threshold for local heritage listing. Low integrity including addition of later verandah, chimneys removed. | Does not satisfy (a) or (d) Not supported for listing |
| 1/17 Albert Road (a) (d) | Recommended for listing | Appears older than the construction date identified. While suitably in character with the street as a Representative Building, lacks any individual significance to warrant listing as a Local Heritage Place. | Does not satisfy (a) or (d) Not supported for listing |
| 38 Venables | Recommended for listing with | A standard symmetrical villa representative of a character | Does not satisfy (a), (d) or (e |

| | Street (a) (d) (e) | minor changes to extent of listing. | property but not of significance in itself (noting it is not constructed of the local sandstone). The date of the house for possible design by FW Dancker is questioned, as dates are not clear, noting also that the title belonged to Dancker's brothers. The association with Mott is not valid. The identified 'significant' industries on the site (brewery and butter factory) were not undertaken in the house but in an adjacent building/s (brewery ruin listed, location of factory unclear). | Not supported for listing | | | |
|-----|---|---|---|--------------------------------|--|--|--|
| 3.3 | Representative Buildings | | | | | | |
| | The Panel raised concern that buildings needed to display appropriate merit for consideration as Representative Buildings. While review of former contributory items for transition to Representative Buildings within the Code does not form part of this DPA, the Panel considered that the issue was of significance in maintaining consistency and value in heritage listing and should be noted for future investigations. | | | | | | |
| 4.0 | Recommendatio | n: | | | | | |
| | 1. The Herit | tage Sub-Committe | e Panel advise the State Planning | Commission that: | | | |
| | (a) 23 | Cameron Road, Mo | ount Barker is supported for listing | as a Local Heritage Place. | | | |
| | (b) The | e remaining propert | ies are not supported for listing as | Local Heritage Places, namely: | | | |
| | • | 11 Exhibition Roa | ad, Mount Barker | | | | |
| | • | 65-67 Gawler Str | eet, Mount Barker | | | | |
| | • | 15-19 Walker Str | eet, Mount Barker | | | | |
| | 1/17 Albert Road, Mount Barker | | | | | | |
| | • | 96 Princes Highway, Littlehampton | | | | | |
| | • | 38 Venables Stre | et, Macclesfield | | | | |
| 5.0 | Meeting closed The Chair thanke | d all in attendance a | and closed the meeting. | | | | |

.....

Allan Holmes CHAIR

KNet # 17658256

Appendix – Legislative Context and Code Transition

Procedural Matters

On 19 March 2021 the new planning system became operational, replacing all operations under the *Development Act 1993* with the *Planning, Development and Infrastructure Act 2016* (PDI Act).

Previously, section 25(15)(b) of the *Development Act 1993* required the Minister for Planning to seek the advice of the Development Policy Advisory Committee (DPAC) prior to making a decision, if the owner of the land proposed for listing objected. DPAC's responsibility was discharged through the Local Heritage Advisory Committee (LHAC), as a sub-committee of DPAC. With the disbanding of DPAC, the State Planning Commission (the Commission) undertook this function.

Similarly, section 22(2)(c) of the PDI Act provides for the Commission to give advice with respect to the amendment of instruments under the PDI Act. The Commission's Heritage Sub-Committee has been established in accordance with Section 29(1)(c) of the PDI Act to hear objectors to heritage listings on behalf of the Commission and provide advice to the Minister on how to proceed. This responsibility is discharged through the Heritage Sub-Committee Panel (the Panel) and comprises Heritage Sub-Committee members.

Acknowledging the Commission's previous role in heritage DPAs, for the remaining Local Heritage in Transition DPAs the Department will continue to seek the Commission's advice on any properties for which an owner objection has been received during consultation, prior to providing the DPA to the Minister for approval. This is to ensure consistency in the Local Heritage listing process and to manage public expectations about being heard by an independent body.

The Panel's advice is based upon an assessment against the Local Heritage criteria. The Criteria have transitioned in full from Section 23(4) of the *Development Act 1993* to section 67(1) of the PDI Act and are outlined in **Attachment 5**.

Transition

When the new planning system became operational, all operations under the *Development Act 1993* were replaced with the new legislation. All remaining development plans were revoked and replaced with the Planning and Design Code. Outstanding DPAs must now be approved by the Minister under the PDI Act and the *Planning, Development and Infrastructure (Transitional Provisions) Regulations 2017* (the Regulations). Council has satisfied the provisions of section 8(5)(a) of the Regulations by submitting the DPA for approval prior to 1 July 2021.

The Amendment Instruction Table prepared for the DPA is therefore superseded. Within the Code, contributory items are recognised as "Representative Buildings" and are identified by the Historic Areas Overlay within the Historic Area Statements. The DPA does not propose any change to policy, or the Code's Historic Area Statements for Mount Barker. There is also no proposed change to the current boundary of the Historic Area Overlay.

Transition into the Code will therefore be limited to amendment to Part 11 of the Code (list of Local Heritage Places), and amendment of the SAPPA to remove identification of the relevant Representative Buildings and to apply the Local Heritage Place Overlay to properties for which local heritage listing has been approved. The Heritage Adjacency Overlay will also be applied to properties adjacent any new Local Heritage Place.

Next Steps

Following approval of a DPA under the Regulations, the Minister may then, by notice in the Gazette, also amend the Planning and Design Code to give effect to the DPA, under Regulation 8(2). This amendment to the Code then triggers a requirement for the Minister to refer the amendment to the Environment, Resources and Development Committee of Parliament (ERDC) under section 74(2) of the PDI Act. Under section 74(3) of the PDI Act, the referred Code Amendment must be accompanied by a Report prepared by the Commission.

In order to expedite the DPA approval process, the Commission has, for all remaining Local Heritage Development Plan Amendments which are required to be transitioned into the Code:

- retained the power to receive and response to consultation from the Minister on a DPA under Regulation 8(1), unless no owner objection has been received during consultation; and
- delegated the power to prepare and provide a report to the ERDC under section 74(3) of the PDI Act

The Department will therefore provide the final recommendations of the Commission (once approved) to the Minister to consider, following consultation under Regulation 8(1). If the DPA is approved and then transitioned into the Code by the Minister, the Department will then prepare and provide to the Minister the ERDC report under delegation from the Commission.

ATTACHMENT 5 – LOCAL HERITAGE CRITERIA

Section 67(1) Criteria – Planning, Development and Infrastructure Act 2016

67—Local heritage

- (1) The Planning and Design Code may designate a place as a place of local heritage value if—
 - (a) it displays historical, economic or social themes that are of importance to the local area; or
 - (b) it represents customs or ways of life that are characteristic of the local area; or
 - (c) it has played an important part in the lives of local residents; or
 - (d) it displays aesthetic merit, design characteristics or construction techniques of significance to the local area; or
 - (e) it is associated with a notable local personality or event; or
 - (f) it is a notable landmark in the area; or
 - (g) in the case of a tree (without limiting a preceding paragraph)—it is of special historical or social significance or importance within the local area.



Heritage Sub-Committee – Panel

Agenda Report for Decision

Meeting Date: Tuesday, 7 September 2021

| Item Name | Development Plan Amendment Advice to the State Planning Commission – Local Heritage in Transition Development Plan Amendment by the Mount Barker District Council |
|-------------------------|---|
| Presenters | Nadia Gencarelli and Catherine Hollingsworth |
| Purpose of Report | Decision |
| Item Number | 1.0 |
| Confidential Item (Y/N) | Y – Advice to the State Planning Commission |
| Related Decisions | Mount Barker District Council – Local Heritage in Transition Statement of Intent Meeting 1 – 20 May 2020 |

Recommendation

It is recommended that the Panel resolves to:

1. Advise the State Planning Commission (the Commission) as to whether the following properties should be designated as Local Heritage Places:

| | Address | Council Action |
|----|-----------------------------------|-----------------------------|
| 1. | 11 Exhibition Road, Mount Barker | Removed |
| 2. | 65-67 Gawler Street, Mount Barker | Removed |
| 3. | 15-19 Walker Street, Mount Barker | Removed |
| | | |
| 4. | 1/17 Albert Road, Mount Barker | Retained |
| 5. | 96 Princes Highway, Littlehampton | Retained |
| | | |
| 6. | 23 Cameron Road, Mount Barker | Retained with minor changes |
| | | to data sheet |
| 7. | 38 Venables Street, Macclesfield | Retained with minor changes |
| | | to extent of listing |

2. That the Chair of the Heritage Sub-Committee Panel (the Panel) be authorised to finalise the advice of the Panel to the Commission.

Background

The Mount Barker District Council submitted the Local Heritage in Transition Development Plan Amendment (DPA) to the Minister for Planning for approval on 30 June 2021. A copy of the Amendment is provided in **Attachment 1**.



The DPA was not placed on Interim Operation.

Discussion

Rationale for the DPA

The last major review of heritage places was undertaken by the Mount Barker District Council in 2007, listing 332 Local Heritage Places and 207 contributory items.

In May 2019, the former Minister for Planning advised Councils that they could prepare a Heritage in Transition DPA to elevate suitable contributory items to Local Heritage Places if they comply with the legislated criteria under the *Development Act 1993*.

Within the Planning and Design Code (the Code), contributory items are now recognised as "Representative Buildings" and are identified by the Historic Areas Overlay within the Historic Area Statements. In the early stages of Code development, however, contributory items were not to be specifically recognised or identifiable under the Code.

In response, the Mount Barker District Council reviewed all existing 207 contributory items. The Review resulted in recommendation of 42 items for listing as Local Heritage Places. The items are located within the townships of Mount Barker, Callington, Echunga, Littlehampton, Macclesfield, Meadows and Nairne. All items, except for two located in Littlehampton and Nairne respectively, are located within former Historic Conservation Areas.

The DPA comprises the *Thematic History of the Mount Barker District, 27 July 2020* by Flightpath Architects. This document includes the Heritage Review survey data sheets.

The DPA released for public consultation, which includes the Thematic History and Heritage Review data sheets, is provided in **Attachment 2**.

Legislative Context

On 19 March 2021 the new planning system became operational, replacing all operations under the *Development Act 1993* with the *Planning, Development and Infrastructure Act 2016* (PDI Act).

Previously, section 25(15)(b) of the *Development Act 1993* required the Minister for Planning and Local Government to seek the advice of the Development Policy Advisory Committee (DPAC) prior to making a decision, if the owner of the land proposed for listing objected. DPAC's responsibility was discharged through the Local Heritage Advisory Committee (LHAC), as a sub-committee of DPAC. With the disbanding of DPAC, the Commission undertook this function.

Similarly, section 22(2)(c) of the PDI Act provides for the Commission to give advice with respect to the amendment of instruments under the PDI Act. The Commission's Heritage Sub-Committee has been established in accordance with Section 29(1)(c) of the PDI Act to hear objectors to heritage listings on behalf of the Commission and provide advice to the Minister on how to proceed. This responsibility is discharged through the Heritage Sub-Committee Panel (the Panel) and comprises Heritage Sub-Committee members.

To inform advice to the Minister for Planning and Local Government, a review process will need to be undertaken by the Panel. Advice to the Minister is based upon an assessment against the Local Heritage criteria. The criteria have transitioned in full from Section 23(4) of the *Development Act 1993* to section 67(1) of the PDI Act and are outlined in **Attachment 3**.

Panel hearings are not open to the general public or media. Objectors are permitted to bring experts to support their provision of evidence to the Panel. Council and its consultants are also provided with an opportunity to respond to questions at the end of the hearing. A copy of the Heritage Sub-Committee, Terms of Reference is provided in **Attachment 4**.

Proposed Amendment

The DPA proposed the following amendments to the Code:

- The addition of 42 new Local Heritage Places (identified by application of the Local Heritage Place Overlay, and listing in Part 11 of the Code)
- Associated amendments to the South Australian Property and Planning Atlas (SAPPA) including deletion of Representative Buildings identified as Local Heritage Places, and application of the Heritage Adjacency Overlay to adjoining properties.

There are no changes to Code policy.

Heritage data sheets were prepared for each of the proposed Local Heritage Places and detail the heritage value and relevant section 67(1) criteria.

It should be noted that all but two of the contributory items that Council is seeking to list have transitioned from the former Mount Barker District Council Development Plan Historic Conservation Areas to the Historic Area Overlay of the Code and are identified as Representative Buildings in SAPPA.

Two items were located outside the Historic Conservation Area. These comprise

- Dwelling at 108 Princess Highway, Littlehampton Residential Zone (allotment split along Historic Conservation Area boundary)
- Former Railway Dam at Lot 2001 Woodside Road, Nairne Open Space Zone

Both properties have been proposed for listing, however, only the dwelling is identified within the Code as a Representative Building. The omission of the Railway Dam comprises a technical error when transitioning to the new Code. No objections were received for either listing.

The Overlay also includes specific Historic Area Statements for each of the former Historic Conservation Areas. The Historic Area Statements for the Mount Barker District Council are provided in **Attachment 5**.

Consultation

A copy of the DPA was released for concurrent agency and public consultation (consultation approval not required) from 25 February 2021 to 29 April 2021. The public meeting was held on 10 May 2021.

Fifteen public submissions were received, seven of which objected to the DPA. The remaining submissions supported the DPA or made requests for amendment to information provided within the data sheets. The data sheets and where necessary, extent of listing, were subsequently updated by Council.

Concerns raised by objectors included diminished property value, unreasonable costs and requirements associated with heritage listing, loss of heritage significance due to later additions, poor structural integrity, impact on insurance premiums and incorrect historical survey information.

Council Review

Following consultation, Council made the changes noted above, including removal of three properties from Local Heritage listing. The decision to remove the properties was made on the basis that significant alterations had reduced heritage integrity.

A table summarising the proposed Local Heritage Places that have been objected to is contained in **Attachment 6.1**.

<u>Transition</u>

As noted, when the new planning system became operational, all operations under the *Development Act 1993* were replaced with the new legislation. All remaining Development Plans were revoked and replaced with the Code. Outstanding DPAs must now be approved by the Minister under the PDI Act and the *Planning, Development and Infrastructure*

Transitional Provisions Regulations 2017 (the Regulations). Council has satisfied the provisions of section 8(5)(a) of the Regulations by submitting the DPA for approval prior to 1 July 2021.

The Amendment Instruction Table prepared for the DPA is therefore superseded. The DPA does not propose any change to policy, or the Code's Historic Area Statements. There is also no proposed change to the current boundary of the Historic Area Overlay. Transition into the Code will be limited to the listing of properties in Part 11 of the Code (Local Heritage Places), and amendment of the SAPPA to remove identification of the relevant Representative Buildings and to apply the Local Heritage Place Overlay to properties for which local heritage listing has been approved. The Heritage Adjacency Overlay will also be applied to properties adjacent any new Local Heritage Place.

State Planning Commission Heritage Sub-Committee Panel

Where it is proposed to designate a place as a Local Heritage Place under section 67(1) of the PDI Act, the Commission will provide the owner of the land (if an objection was received) reasonable opportunity to make a submission to the Commission on the proposed designation.

The Department wrote to the seven property owners who objected to the proposed listing of their properties, inviting submissions (written and/or verbal) to the Panel. Submissions closed on Wednesday 1 September 2021, however no submissions were received. There will therefore be no Hearing, however, a Panel meeting will be held to consider the seven proposed Local Heritage Places that have been objected to. Council's planning staff and heritage advisor have been invited to attend the meeting to respond to any queries by the Panel.

The Panel is now requested to consider the Local Heritage Places that have been objected to. Information on each property objected to is provided in **Attachment 6.2**.

| Prepared by: | Catherine Hollingsworth |
|--------------|-------------------------|
| Endorood by: | Prott Stainar |
| Endorsed by: | Diell Steinei |
| Date: | 31 August 2021 |

| Atta | achments: | Knet reference |
|------|--|------------------------------|
| 1. | Local Heritage in Transition DPA by the Mount Barker District Council – Amendment for Approval | #17583630 |
| 2. | DPA for public consultation | #16762975 |
| 3. | Section 67(1) Criteria – PDI Act 2016 | #17578879 |
| 4. | Heritage Sub-Committee Terms of Reference | #17578942 |
| 5. | The Historic Area Statements for Mount Barker | #17581513 |
| 6 | Heritage Places Information Pack | |
| | 6.1 Summary Table 6.2 Information on Objector Properties Location Map Heritage Assessment Report Objector Submission Copy of Council's summary of submission and recommendation of the property | #17581612 #17607249 on |

| ltem No. | Item Address and Photograph | Place Number | Extent of Listing for Approval | Section 67(1) Criteria |
|-------------|-----------------------------------|--------------|---|------------------------------|
| | REMOVED | | | |
| 1. | 11 Exhibition Road, Mount Barker | MTB13 | Dwelling | a d |
| | | | External form and materials of the double fronted cottage. | |
| 2. | 65-67 Gawler Street, Mount Barker | MTB17 | Retail showroom and offices The external form and materials of the 1958 office building. Including steel-framed windows and verandah evident in early photographs of the building. Excluding addition of similar scale, constructed to the east of the main building. | a b |

| 3. | 15-19 Walker Street, Mount Barker | MTB22 | Chemist shop/stationers and attached dwelling/s External walls and hipped roof form of the early row cottages that have been adaptively reused as shops. | а |
|----|-----------------------------------|-------|--|-----|
| | RETAINED | | | |
| 4. | 1/17 Albert Road, Mount Barker | МТВЗ | Dwelling External form and materials of the symmetrical cottage. | a d |
| 5. | 96 Princes Highway, Littlehampton | LH2 | Dwelling Whole of the external form and materials of the bungalow villa and generous allotment setting. | a d |

| | RETAINED WITH MINOR CHANGES | | | |
|----|----------------------------------|------|--|-------|
| 6. | 23 Cameron Road, Mount Barker | MTB9 | Dwelling External form and materials of the double fronted symmetrical dwelling. Excluding outbuildings and later additions. (change to data sheet only, not listing) | a d |
| 7. | 38 Venables Street, Macclesfield | MAC1 | Dwelling The external form and materials of the symmetrical villa. and the stone Stable/Coach house to rear of the dwelling. | a d e |